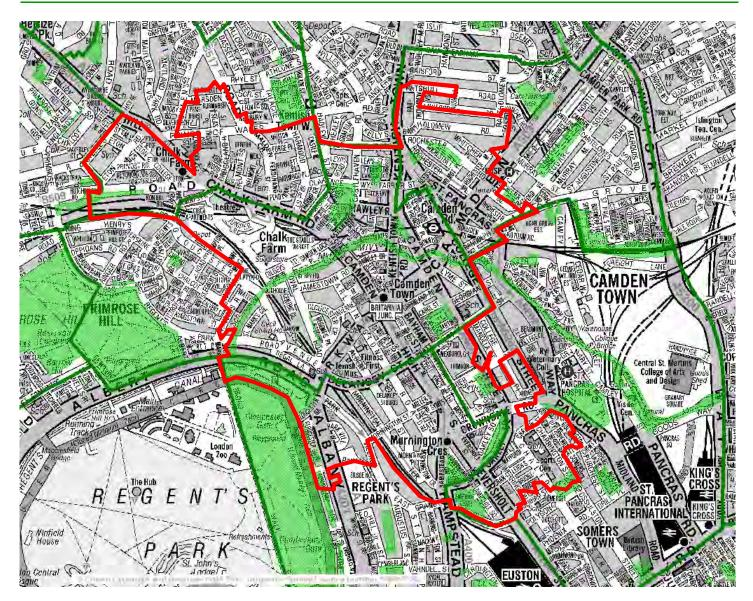
Camden Central





Population: 26,946 Land area: 202.853 hectares

December 2015

Strengths

Economic

Camden Central has a large number of jobs: 23,400

Significant retail presence

Has a designated town centre

Has a business improvement district - Camden Town Unlimited

Health & Well-being

Men have a longer life expectance than the Camden figure at 82.3 years (Camden 79 years)

Environment & Transport

All homes have access to a metropolitan park

94% of homes have access to a district park

75.1% of homes have access to a local, small or pocket park

91.9% of homes have access to nature

There are good public transport links

Camden Central has a PTAL score of 6.6 (Camden: 5.6)

Knowledge, Skills & Experience

61.6% of pupils achieved KS4 GCSE 5+ A*-C inc English and maths (Camden: 59.9%)

Community

91.8% of under 5s are registerd with Early years

Challenges

Social

3 of the 15 Camden Central LSOAs are in the top 10% in England for probability of loneliness of those aged 65 and over

Economic

18.9% of working age adults are on out of work benefits (Camden: 9.3%)

The lowest average household income in the neighbourhood is £27,852 (Camden Central: £42,820, Camden: £52,962)

80.2% of families are receiving tax credits (Camden: 61.1%)

Health & Well-being

Smoking prevalence is at 25% (Camden: 20%)

Knowledge, Skills & Experience

17.3% of residents have no qualifications (Camden: 12.7%)

Community

Crime rate of 328 - the highest in the borough (Camden 124.4)

Violence against the person rate of 49 - the highest in the borough (Camden 20.2)

Drugs rate of 62 - the highest in the borough (Camden: 9)

22.1% of adults are on the adult social care system (Camden: 16.8%)

53.7% of children are on the children's social care system (Camden: 40.7%)

Multiple deprivation

Lower super output areas* that fall within 10% most deprived in England

(Camden Central = 15 LSOAs)

Most deprived in England (1 LSOA)

Income deprivation (3 LSOAs)

Crime and disorder deprivation (9 LSOAs)

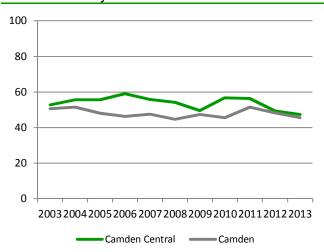
Living environment deprivation (7 LSOAs)

Income deprivation affecting children (8 LSOAs)

Income deprivation affecting older people (6 LSOAs)

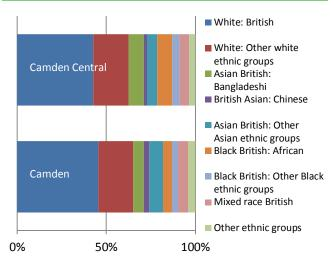
* A lower super output area is a geography for the collection and publication of small area statistics. It has an average of roughly 1,500 residents and 650 households

26,946 132.8 There will be a population increase of people live in residents per hectare, Camden Central, comapred to 105.4 across 21.5% in 11.466 households Camden overall by 2028 General fertility rate

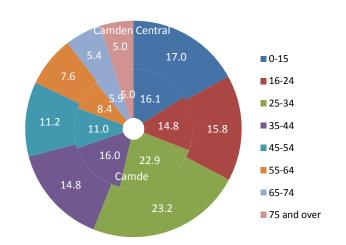


10 8 6 Δ 2 Ω 2003 2004 2005 2006 2007 2008 2009 2010 2011 2012 2013 Camden Central - Camden

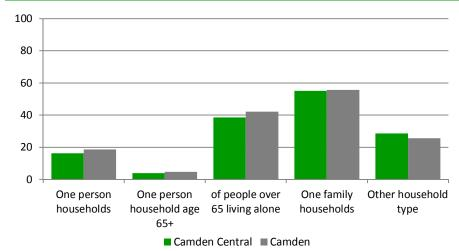
Ethnicity



Age



Households



There are 2,649

families in Camden Central with dependent children and 5,019 dependent children

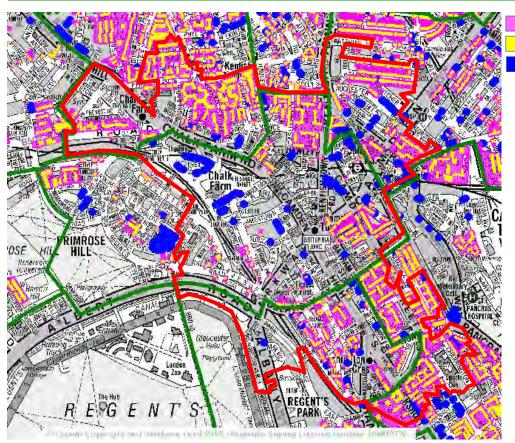
38.6%

of people aged over 65 live alone compared to 42.2% in Camden

Crude mortality rate (deaths per 1,000)

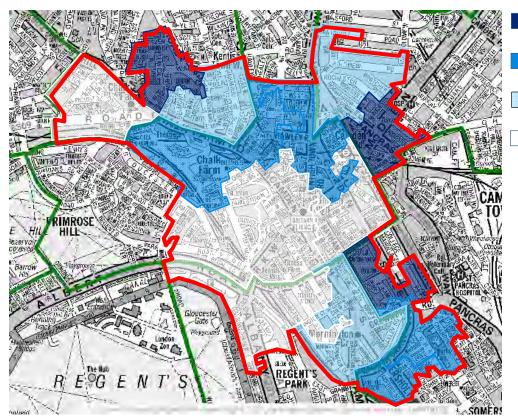
Social

Social housing



Council housing estate Council housing block Housing association property

Probability of Ionliness for those aged 65 and over



Within 10% LSOAs most lonely in England
10% to 20% LSOAs most lonely in England
20% to 30% LSOAs most lonely in England
Other

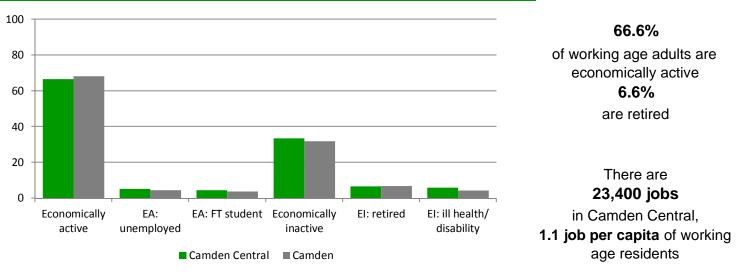
Social

Significantly different							R	ange
Significantly better	entral						Lowest	Highest
Significantly worse	Camden Central	%	% Camden	Less	More	Variance	N'hood	Pood'N
Population								
Total people	26,9						1,710 Highgate Hill	32,159 West Hampstead
Population density people per hectare)	132	2.8	105.4				10.9 Highgate Hill	182.3 Gospel Oak
Gender Male	13214	40.0	40.0			0.1	10.0 Destas suth D	55.5 Fitzrovia
	13214	49.0 51.0	48.9 51.0			0.1	46.6 Dartmouth Park	
Female General Fertility Rate (Camden Town with Primrose Hill ward), tre		51.0	51.0			-0.1	44.5 Fitzrovia	53.4 Dartmouth Park
2003	158	52.7	50.5			2.2	N/A	N/A
2004	156	52.7 55.6	50.5 51.5			4.1	N/A N/A	N/A N/A
2004	167	55.0	48.0			4.1	N/A N/A	N/A N/A
2005	174	59.0	46.2			12.8	N/A N/A	N/A N/A
2007	162	55.9	47.6			8.3	N/A	N/A
2008	157	54.1	44.6			9.5	N/A	N/A
2009	151	49.5	47.3			2.2	N/A	N/A
2010	170	56.7	45.5			11.2	N/A	N/A
2011	169	56.3	51.5			4.8	N/A	N/A
2012	163	49.4	48.2			1.2	N/A	N/A
2013	161	47.4	45.5			1.9	N/A	N/A
Crude Mortality Rate (CTwPH ward) deaths per 1000, trend data								
2003	77	6.1	6.4			-0.3	N/A	N/A
2004	78	6.2	6.3			-0.1	N/A	N/A
2005	79	6.3	6.1			0.2	N/A	N/A
2006	65	5.2	5.7			-0.6	N/A	N/A
2007	78	6.2	5.7			0.5	N/A	N/A
2008	64	5.1	5.4			-0.3	N/A	N/A
2009	39	3.1	5.1			-2.0	N/A	N/A
2010	45	3.6	5.1			-1.6	N/A	N/A
2011	64	5.1	5.0			0.1	N/A	N/A
2012	63	5.0	4.9			0.1	N/A	N/A
2013	71	5.6	5.2			0.4	N/A	N/A

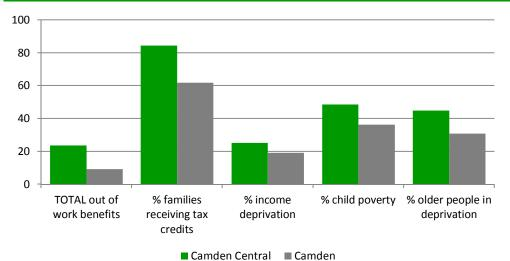
Population increase						
2018	29626	12.4	8.8	3.6	4.7 Belsize Park	28.9 Somers Town
2023	31032	17.8	12.6	5.2	7.0 Belsize Park	42.4 Somers Town
2028	32009	21.5	16.1	5.4	9.5 Belsize Park	47.4 Somers Town
Ethnic Group (Jan 2013)						
% White English/Welsh/Scottish/N Irish	11444	43.4	44.0	-0.6	32.1 Somers Town	69.1 Highgate Hill
% White Irish	954	3.6	3.2	0.4	1.9 Regents Park	5.3 Kilburn Priory
% White Gypsy/Irish Traveller	27	0.1	0.1	0.0	0.0	0.2 H. Hill, Cl'well
% White Other	4339	16.5	19.0	-2.5	11.5 Gospel Oak	25.6 Belsize Park
% Mixed White & Black Caribbean	336	1.3	1.1	0.1	0.4 Fitzrovia	2.0 Dartmouth Park
% Mixed White & Black African	239	0.9	0.8	0.1	0.2 Hihggate Hill	1.5 Swiss Cottage
% Mixed White & Asian	403	1.5	1.8	-0.2	1.1 Kings Cross, Som	3.6 Covent Garden
% Mixed Other	474	1.8	1.9	-0.1	1.0 Holborn	2.4 Euston
% Asian British Indian	466	1.8	2.8	-1.0	0.8 Gospel Oak	6.1 Fitzrovia
% Asian British Pakistani	108	0.4	0.7	-0.3	0.1 Highgate Hill	1.4 Swiss Cottage
% Asian British Bangladeshi	2261	8.6	5.7	2.9	0.1 Highgate Hill	18.9 Somers Town
% Asian British Chinese	509	1.9	2.9	-1.0	0.9 Parliament Hill & F	8.6 Fitzrovia
% Asian British Other	928	3.5	4.0	-0.5	1.1 Parliament Hill & H	6.4 Fitzrovia
% Black British African	1822	6.9	4.9	2.0	0.6 Highgate Hill	8.6 Kings Cross
% Black British Caribbean	481	1.8	1.6	0.2	0.2 Highgate Hill	2.6 Gospel Oak
% Black British Other	619	2.3	1.7	0.6	0.5 Highgate Hill	2.8 Gospel Oak
% Other Ethnic Group Arab	332	1.3	1.6	-0.3	0.1 Highgate Hill	5.0 Kilburn Priory
% Any Other Ethnic Group	610	2.3	2.3	0.0	0.6 Highgate Hill	3.2 Fitzrovia
Country of birth						
% born outside the UK	10418	39.5	42.5	-3.0	26.3 Dartmouth Park	52.7 Swiss Cottage
% born in the EU	3197	12.1	13.0	-0.9	9.1 Dartmouth Park	17.3 Fitzrovia
% born in other countries	7224	27.4	29.5	-2.1	17.3 Dartmouth Park	40.0 Swiss Cottage
Age (Jan 2013)						
% 0-15	4475	17.0	16.1	0.9	9.0 Covent Garden	21.4 Gospel Oak
% 16-24	4171	15.8	14.8	1.0	6.8 Highgate Hill	38.8 Fitzrovia
% 25-34	6124	23.2	22.9	0.4	12.6 Highgate Hill	31.5 West Hampstead
% 35-44	3899	14.8	16.0	-1.2	12.9 Fitzrovia	19.2 Belsize Park
% 45-54	2940	11.2	11.0	0.2	8.0 Fitzrovia	15.4 Highgate Hill
% 55-64	2003	7.6	8.4	-0.8	5.6 Fitzrovia	15.1 Highgate Hill
% 65-74	1426	5.4	5.9	-0.5	4.0 Fitzrovia	11.8 Highgate Hill
% 75 and over	1314	5.0	5.0	0.0	2.7 Fitzrovia	7.7 Highgate Hill
Disability or Long Term health problem						
% day to day activities limited a lot	2289	8.7	7.0	1.6	4.1 Highgate Hill	11.9 Gospel Oak
% day to day activities limited a little	2246	8.5	7.4	1.1	5.3 Fitzrovia	10.0 Gospel Oak
% not limited	21817	82.8	85.6	-2.8	78.1 Gospel Oak	90.4 Highgate Hill
//	21017	5210	00.0	2.0	. orr cooper our	001111191/94t01111

lumber of people with learning disabilities	41					
					N/A	N/A
	403				N/A	N/A
lumber of people partially sighted	83				N/A	N/A
lumber of people with hearing loss	10	5			N/A	N/A
leligion						
6 Christian	8819	33.5	34.0	-0.5	28.8 Fitzrovia	39.2 Gospel Oak
6 Buddhist	273	1.0	1.3	-0.2	0.3 Highgate Hill	2.0 Fitzrovia
6 Hindu	260	1.0	1.4	-0.4	0.5 Dartmouth Park	3.2 Fitzrovia
6 Jewish	587	2.2	4.5	-2.2	0.3 Somers Town	12.0 Highgate Hill
6 Muslim	4342	16.5	12.1	4.4	0.9 Highgate Hill	27.8 Somers Town
ώ Sikh	44	0.2	0.2	0.0	0.0 Camden NT, High	0.5 Fitzrovia
6 Other religion	128	0.5	0.6	-0.1	0.3 Holborn, S Town	1.0 Dartmouth Park
6 of no religion	6775	25.7	25.5	0.2	17.2 Regents Park	37.2 Camden New Town
6 religion not stated	5124	19.4	20.5	-1.1	17.4 Somers Town	26.9 Fitzrovia
dult Lifestage: Age 16-75 and over		0.0				
6 adults with no dependent children	15954	73.6	73.7	-0.1	64.2 Gospel Oak	86.7 Fitzrovia
adults with dependent children	5724	26.4	26.3	0.1	13.3 Fitzrovia	35.8 Gospel Oak
lousing						
lumber of dwellings	11,8	29			798 Highgate Hill	14972 West Hampstead
lumber of households	11,4	66			722 Highgate Hill	15154 West Hampstead
lousehold composition (people)						
6 one person households	4264	16.3	18.6	-2.3	12.3 Highgate Hill	27.7 Bloomsbury
6 one person household age 65 and over	1058	4.1	4.8	-0.7	3.8 Camden New Tow	8.0 Primrose Hill
6 of people over 65 living alone		38.6	42.2	-3.6	21.8 Dartmouth Park	57.9 Kilburn Priory
6 one family households	14383	55.1	55.7	-0.6	36.4 Fitzrovia	67.8 Highgate Hill
6 other household type (in a household with more than one family, share	7470	28.6	25.7	2.9	17.5 Primrose Hill	35.1 Covent Garden
amilies in households (families)						
6 with dependent children in family (families)	2649	45.3	44.5	0.8	33.1 Fitzrovia	55.8 Gospel Oak
otal number of dependent children (persons)	5,01				N/A	N/A
one parent households: 16-74 households						
6 households that are lone parent households with dependent children	912	7.9	6.4	1.5	2.7 Primrose Hill	19.1 Kilburn Priory
one parents of all with dependent children						
6 of all people with dependent children that are lone parents	912	15.9	13.4	2.5	3.8 Highgate Hill	19.5 Gospel Oak

Economic activity



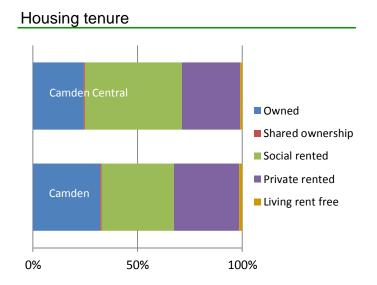
Benefits and income



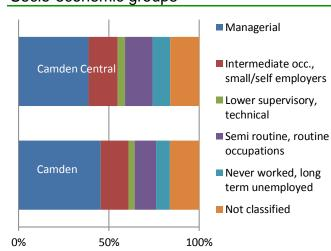
The average annual houshold income is £42,820

compared to £52,962 for Camden

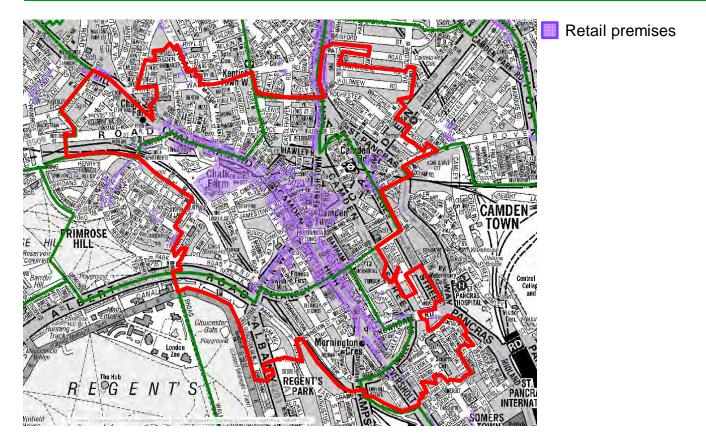
80.2% of families are on tax credits compared to 61.8% for Camden families



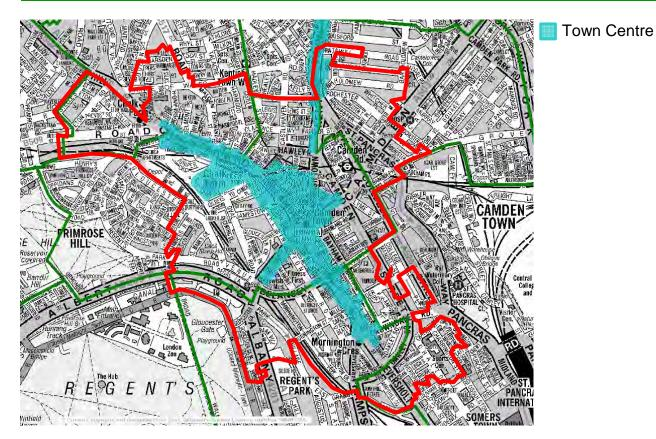
Socio-economic groups



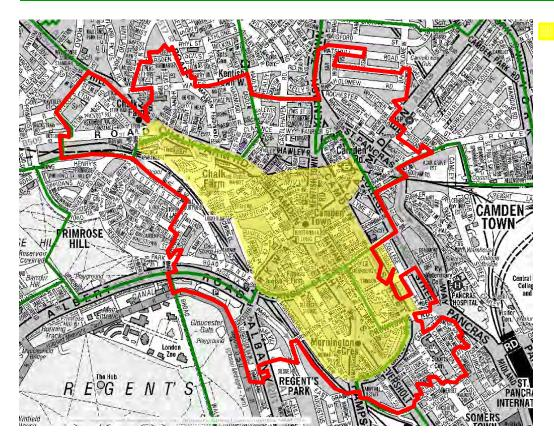
Retail presence



Designated Town Centre



Business Improvement District




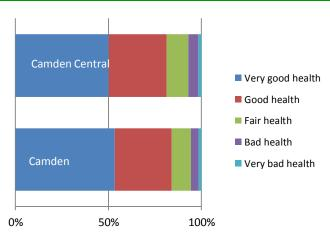
Camden Town Unlimited

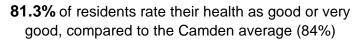
Significantly different	_							Ra	nge	
Significantly better	ntra							Lowest		Highest
Significantly worse	on Camden Central	%	% Camden	Less	More	Variance		N'hood		N'hood
Economic Activity: Age 16-74										
% economically active	13687	66.6		1		-1.5		Euston	75.9	Belsize Park
% economically active: unemployed	1078	5.2				0.7	1.6	Highgate Hill	7.0	Gospel Oak
% economically active: full time student	915	4.4				0.6	1.7	Primrose Hill	8.5	Euston
% economically inactive	6876	33.4	31.9			1.5	24.1	Belsize Park	48.3	Euston
% economically inactive: retired	1365	6.6				-0.3	5.4	Camden NT	10.6	Primrose Hill
% economically inactive: ill health/disability	1219	5.9	4.4			1.5	1.2	Highgate Hill	8.6	Gospel Oak
Jobs										
Number of jobs	234	00					600	Highgate Hill	55,400	Bloomsbury
Jobs per capita of persons of working age	1.	1	2.1			-1.0	0.2	Gospel Oak	19.1	Holborn
Working hours										
% working part time	3121	29.3				6.4		Belsize Park	64.3	Somers Town
% working part time:men	1305	12.3				3.1	6.6	Belsize Park	14.9	Somers Town
% working part time: women	1813	17.0	13.7			3.3	11.0	Holborn	22.4	Euston
% working full time over 49 hours	2431	22.8	23.0			-0.2	11.5	Somers Town	31.5	Primrose Hill
% working 49+ hours men	1664	15.6				0.2	8.4	Somers Town	21.7	Hampstead
% working 49+ hours women	767	7.2	7.6			-0.4	3.1	Somers Town	10.8	Primrose Hill
Income										
MEAN Annual Household Income estimate	£42,	820	£52,962			-£10,142	£31,472	Somers Town	£96,649	Highgate Hill
MEDIAN Annual Household Income estimate	£29,	190	£39,847			-£10,657	£23,520	Somers Town	£73,024	Highgate Hill
Benefits claimants 16-74										
% receiving Job Seekers Allowance	460	3.4	1.7			1.7	0.5	Highgate Hill	4.8	Somers Town
% receiving ESA and Incapacity Benefit	1775	13.0	6.4			6.6		Highgate Hill	20.5	Gospel Oak
% lone parents receiving Lone Parent Allowance	265	29.1	26.8			2.3	0.0	Highgate Hill	41.7	Somers Town
% receiving other income related benefits	80	0.6	0.3			0.3		H. Hill, P'mnt Hill &	1.6	Clerkenwell
% TOTAL out of work benefits	2580	18.9	9.3			9.5	4.2	Highgate Hill	29.9	Somers Town
% of families receiving tax credits	2125	80.2	61.8			18.4	5.3	Highgate Hill	91.0	Somers Town

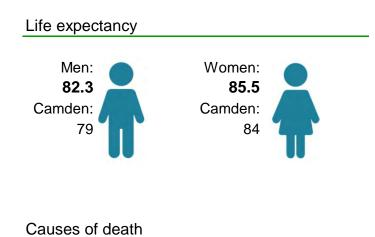
Income deprivation (Camden Town with Primrose Hill ward))					
% income deprivation	19.	5	19.1	0.4	7.1 Hampstead	34.4 Somers Town
% child poverty	33.	1	36.3	-3.2	9.8 Hampstead	52.3 Kilburn Priory
% older people in deprivation	31.	6	30.8	0.8	14.1 Hampstead	49.1 Somers Town
Childcare availability						
Number of nurseries	7				N/A	N/A
Number of nursery places	18	2			N/A	N/A
Number of child minders	18	;			N/A	N/A
Number of childminding places	64	۱ I			N/A	N/A
Childcare places per child under 5 (0-5)	1,467	0.16	0.27	-0.1	0.02 P'mnt Hill & Heath	1.1 Highgate Hill
Housing tenure (persons)						
% owned	6299	24.1	32.0	-7.9	9.8 Euston	77.2 Highgate Hill
% shared ownership	149	0.6	0.6	-0.1	0.1 Clerkenwell	1.9 Kings Cross
% social rented	12128	46.4	34.7	11.8	1.9 Highgate Hill	68.6 Somers Town
% rented from the council	9610	36.8	24.9	11.9	1.4 Highgate Hill	55.7 Gospel Oak
% private rented	7252	27.8	31.1	-3.4	14.5 Gospel Oak	49.9 Fitzrovia
% living rent free	289	1.1	1.6	-0.5	1.0 W. Hampstead	3.3 Fitzrovia
Socio-economic group: 16-74						
% higher managerial, administrative and professional	3133	15.2	19.1	-3.9	6.9 Euston, S. Town	29.9 Highgate Hill
% lower managerial, administrative and professional	4782	23.3	26.2	-2.9	12.9 Euston	36.7 Highgate Hill
% intermediate occupations	1688	8.2	7.9	0.3	4.9 Fitzrovia	9.7 Gospel Oak
% small employers and own account workers	1633	7.9	7.5	0.4	4.5 Fitzrovia	11.2 Highgate Hill
% lower supervisory and technical	858	4.2	3.4	0.8	2.1 H'mpstd, H. Hill, R.	5.6 Gospel Oak
% semi-routine occupations	1832	8.9	7.2	1.8	3.1 Highgate Hill	12.6 Gospel Oak
% routine occupations	1302	6.3	4.8	1.6	1.6 Highgate Hill	9.0 Gospel Oak
% never worked	1584	7.7	5.9	1.8	1.9 Highgate Hill	13.1 Somers Town
% long term unemployed	411	2.0	1.8	0.2	0.4 Highgate Hill	2.9 Clerkenwell
% not classified	3340	16.2	16.3	-0.1	6.8 Primrose Hill	43.5 Fitzrovia

Health & Well-being

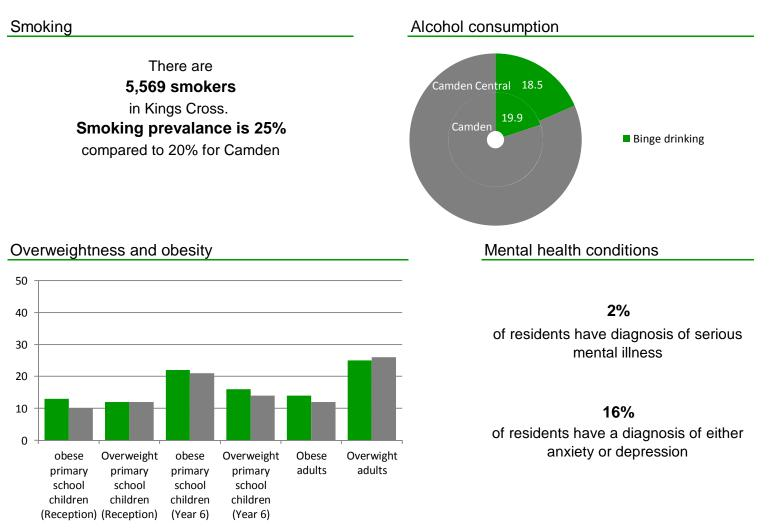








Causes of death Primary: Cancer Secondary: Cardiovascular disease



Camden Central Camden

Health & Well-being

Significantly different	_							Ra	nge	
Significantly better	Centra							Lowest		Highest
Significantly worse	o Camden Central	%	% Camden	Less	More	Variance		N'hood		poodNN
Wellbeing				,						
Level of life satisfaction	7.1		7.2			-0.1	7.0			Highgate Hill
Level of happiness	7.0		7.1			-0.1	6.9			Highgate Hill
Level of worthwhileness	7.4	4	7.4			0.0	7.2		7.8	Highgate Hill
Life expectancy (Camden Town with Primrose Hill ward)										
Men	82.		79.0			3.3		K. Town ward		Belsize ward
Women	85.	5	84.0			1.5	79.4	K. Town ward	88.8	H&CG ward
General health										
% very good health	13211	50.1	53.4			-3.3		Gospel Oak	85.0	Primrose Hill
% good health	8227	31.2	30.6			0.7	9.5	Primrose Hill	33.2	Covent Garden
% fair health	3068	11.6	10.4			1.2	4.4	Primrose Hill	14.5	Somers Town
% bad health	1378	5.2	4.2			1.1	1.0	Primrose Hill	7.1	Gospel Oak
% very bad health	468	1.8	1.4			0.3	0.0	Primrose Hill	2.8	G. Oak, S. Town
Main causes of death										
Primary	Can	cer						N/A		N/A
Secondary	CV	D						N/A		N/A
Healthy eating (CTwPH ward)										
% of adults eating healthily		40.5	41.6			-1.1	29.8	S. Town MSOA	51.3	Hampstead ward
Overcrowding										
% person living in overcrowding	6826	26.0	20.2			5.8	5.0	Highgate Hill	33.0	Somers Town
Obesity										
% obese primary school children (Reception class)	88	13.0	10			3.0	5.0	Dartmouth Park	16.0	Euston
% overweight primary school children (Reception class)	82	12.0	12			0.0	6.0	Euston	16.0	Gospel Oak
% obese primary school children (Year 6)	139	22.0	21			1.0	11.0	Camden NT	29.0	Euston
% overweight primary school children (Year 6)	104	16.0	14			2.0	8.0	Dartmouth Park	22.0	Euston
% obese adults	2,249	14.0	12			2.0		Bloomsbury	19.0	G. Oak, S. Town
% overweight adults	4,144	25.0	26			-1.0		Fitzrovia		Clerkenwell

Alcohol consumption							
% adults binge drinking (Bloomsbury, Kinbgs Cross, H&CG wards)		18.5	19.9		-1.4	12.3 S. Town MSOA	24.8 H&CG ward
% higher or increased risk drinkers	1,641	9.0	7		2.0	3.0 Regents Park	12.0 Camden NT
Smoking prevalence and mortality							
Number of smokers	5,5	69				N/A	N/A
% smoking prevalence	2	5	20		5.0	12.0 Fitzrovia, H. Hill	27.0 Gospel Oak
Average number of deaths from lung cancer or COPD	21	3				N/A	N/A
Rate of deaths lung cancer COPD per 1,000	1.	5	0.8		0.7	0.6 Covent Garden	2.9 Euston
Average number of deaths from heart disease	2	7				N/A	N/A
Rate of deaths lung cancer COPD per 1,000	1.	9	1.0		0.9	0.6 Clerkenwell, Holbo	2.2 Kilburn Priory
Mental health conditions							
% diagnosis of serious mental health illness	458	2.0	2		0.0	0.0 Fitzrovia	2.0
% diagnosis of either anxiety or depression	3689	16.0	15		1.0	6.0 Fitzrovia	19.0 Gospel Oak

Environment & Transport

Land



The total land area of Camden Central is 202.853 hectares

9.9% of land in Camden Central is public green space

Access to parks and nature

75.1% of homes in Camden Central have access to a local, small or pocket park

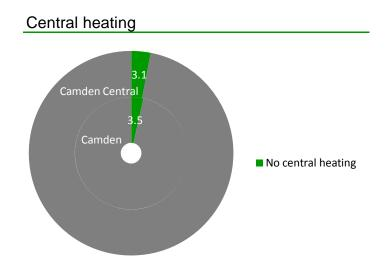
> 91.9% of homes in Camden Central have access to nature

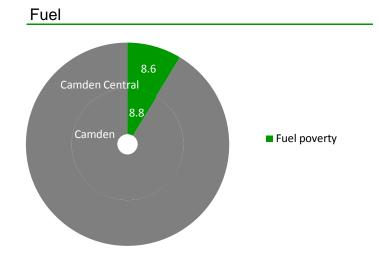
Transport

Camden Central has an average **public transport accessibility** score of **6.6** (out of 8)

Main roads

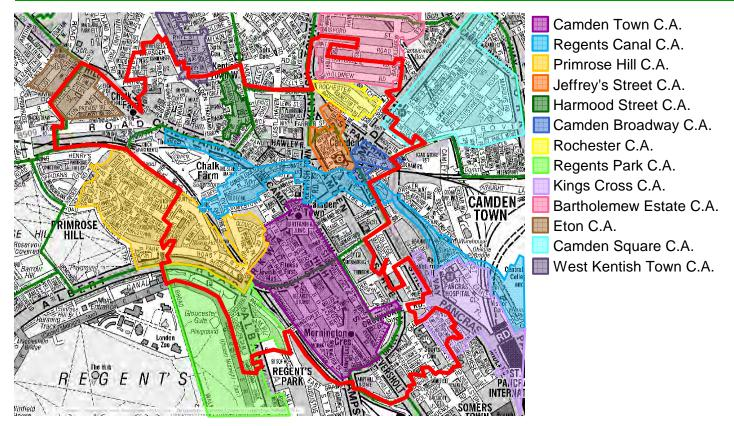
The main roads in Camden Central are: Camden High Street Haverstock Hill Kentish Town Road Bayham Street Royal College Street Eversholt Street Hampstead Road Camden Road



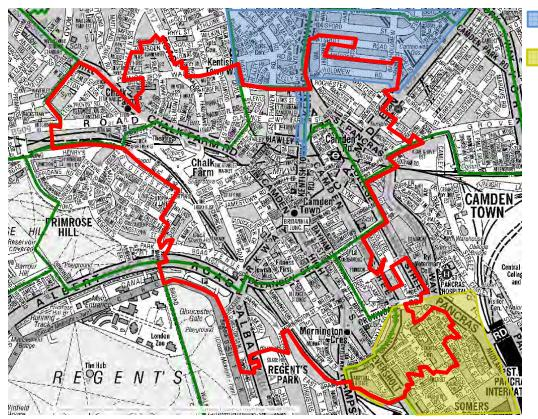


Environment and Transport

Conservation areas



Neighbourhood Planning Area and Forum



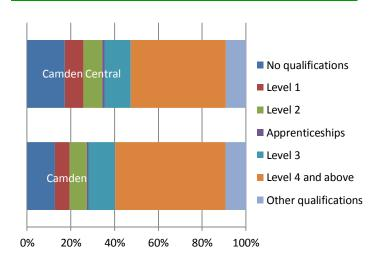
Kentish Town Neighbourhood Forum Somers Town Neighbourhood Forum


Environment & Transport

Significantly different	_					R	ange
Significantly better	Central					Lowest	Highest
Significantly worse	Camden	Camden			Φ		
	am	am	<i>(</i> 0	Φ	Variance	oq	ро
	No %	<u> </u>	Less	More	/ari	pooq'N	pooq
Land	110 70	70		~	/		
Total area (hectares)	202.853					33.599 Euston	385.346 Hamsptead
Land use							
Domestic gardens (hectares)	28.079					N/A	N/A
Public green space (hectares)	20.084					N/A	N/A
% of total land area that is public green space	9.9	24.8			-14.9	1.6 Covent Garden	73.0 P'mnt Hill & Heath
Public green space per capita (square metres)	7.45	24.50			-17.1	1.3 sqm Covent Garden	599.3 sqm Highgate Hill
Access to nature and parks (CTwPH ward)							
% homes deficient access to regional park	46.1					0.0	100.0
% homes deficient access to metropolitan park	0.0					0.0	16.7
% homes deficient access to district park	6.0					0.0	100.0
% homes deficient access to LSPP	24.9					0.0	65.7
% homes deficient access to nature	8.1					0.0	98.2
Transport							
Number of bus routes	19					N/A	N/A
Number of Underground stations	3					N/A	N/A
Number of Overground stations	1					N/A	N/A
% that travel to work by bicycle	904 4.4	6.5			-2.1	8.9 Dartmouth Park	2.2 Fitzrovia
Public transport accessibility level (PTAL) score	6.6	5.6			1.0	2.8 Highgate Hill	8.0 H'brn, C. G'dn, C'wll
Number of cars or vans in the area	4,648					N/A	N/A
% households with 2 or more cars or vans	636 5.5	7.1			-1.6	0.6 Camden New Tow	I 34.9 Highgate Hill
Main roads	Camden High St, Haver	stock Hill, Ke	ntish Town F	d, Bayham S	St, Royal Co	llege St, Eversholt St, Hampstead	Rd, Camden Rd
Annual air emmissions (CTwPH ward)							
Particulate matter (PM10) range	19.7					18.3 Highgate ward	21.5 H&CG ward
Nitrogen oxide (NOx) range	67					52.0 Highgate ward	92.2 H&CG ward
Nitrogen dioxide (NO2) range	39.7					33.8 Highgate ward	49.6 H&CG ward
Central heating and fuel							
% households with no central heating	357 3.1	3.5			-0.4	1.9 Highgate Hill	6.2 Holborn
% households in fuel poverty	939 8.6	8.8			-0.2	7.0 Regents Park	14.5 Fitzrovia

Knowledge, Skills & Experience

Qualifications





English language proficiency

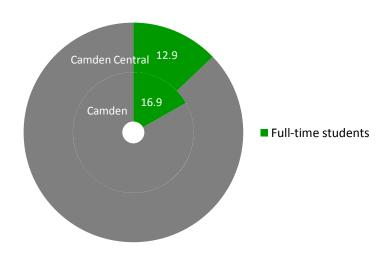
Industry

There are more working age residents employed in professional, technical and science than any other industry

Work skills & experience

The top work experience skill in Camden Central is **artistic, literary and media**

Full-time students

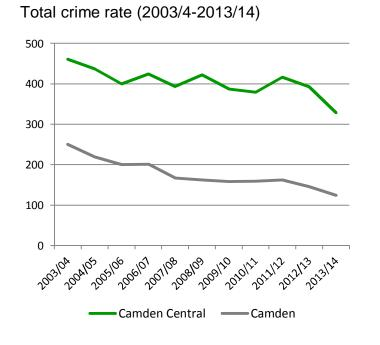


There are **3,470** full-time students living in Camden Central

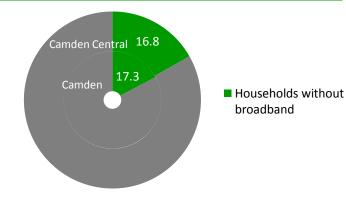
Knowledge, Skills & Experience

Significantly different	_							R	ange	
Significantly better	Centra							Lowest		Highest
Significantly worse	Camden Central		Camden	SS	le	Variance		poou		N'hood
	No	%	%	Less	More	Va		4 N		h'N
Qualifications: Age 16 and Over										
% with no qualifications	3776	17.3	12.7			4.6		Highgate Hill	25.2	Gospel Oak
% with Level 1: 4 O Levels/GCSEs/CSEs/NVQ Level 1	1866	8.5	6.8			1.7		Fitzrovia		Gospel Oak
% with Level 2: 5+ O Levels etc (A*-C), 1 A Level, NVQ Level 2	1872	8.6	7.8			0.7	4.9	Fitzrovia	10.8	Somers Town
% on Apprenticeships	228	1.0	0.8			0.2	0.4	Fitzrovia	1.4	Holborn
% with Level 3: 2 A Levels, NVQ Level 3	2623	12.0	12.1			-0.1	7.0	Primrose Hill		Fitzrovia
% with Level 4 and above: Batchelors degree, Masters degree, PhD, N	9502	43.4	50.5			-7.1	26.7	Somers Town	65.2	Highgate Hill
% with other qualifications: Vocational/work qualifications, foreign n-spe	2010	9.2	9.2			0.0	5.5	Highgate Hill	12.5	Kilburn Priory
Education (CTwPH ward)										
% achievening KS4 GCSE 5+ A*-C (inc English & Maths)	61.	6	59.9			1.7	48.9	H. Town ward	69.1	R. Park Ward
Proficiency in English: Age 3 and over										
% whose main language English	19266	75.6	76.5			-0.9	66.9	Somers Town	92.6	Highgate Hill
MLNE: % that speak English very well	3058	12.0	12.8			-0.8	4.9	Highgate Hill	17.5	Covent Garden
MLNE: % that speak English well	2042	8.0	7.4			0.6	2.0	Highgate Hill	11.4	Somers Town
MLNE: % that cannot speak English well	942	3.7	2.7			1.0	0.5	Highgate Hill	6.0	Somers Town
MLNE: % that cannot speak English	172	0.7	0.5			0.2	0.0	Highgate Hill	1.1	Somers Town
Full-time students										
No. of full time students	3,47	' 0					-	N/A		N/A
% of residents that are full time students	12.	9	16.9			-4.0	5.7	Primrose Hill	38.6	Euston
Industry										
Top three industries residents employed (highest first)	Profession	al, techr	nical and s	cientific						
	Wholesale	and reta	ail							
	Informatio	n and co	mmunicat	ion						
Occupation	• 									
Rank of top 5 work skills and knowledge (highest first)	Artistic, lite	erary and	d media							
	Business r			nistration						
	Teaching a									
	Sales and									
	Elementary administration and services									

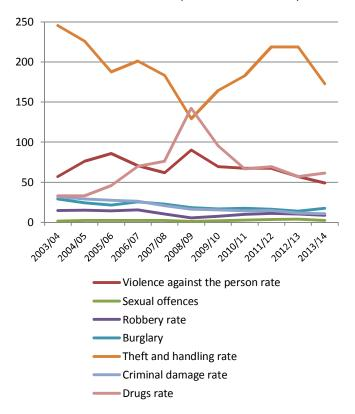
Community safety



Digital inclusion

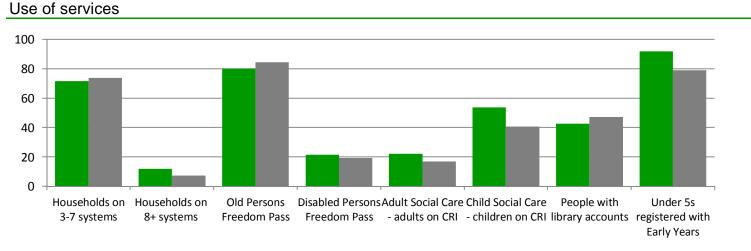


Notifiable crimes rate (2003/4-2013/14)



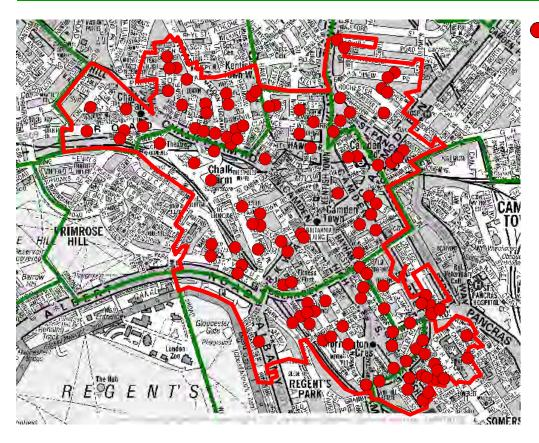
Caring responsibilities

There are 2318 carers in Camden Central equating to 8.8% of the overall population



Camden Central Camden

Broadband non-adopting households



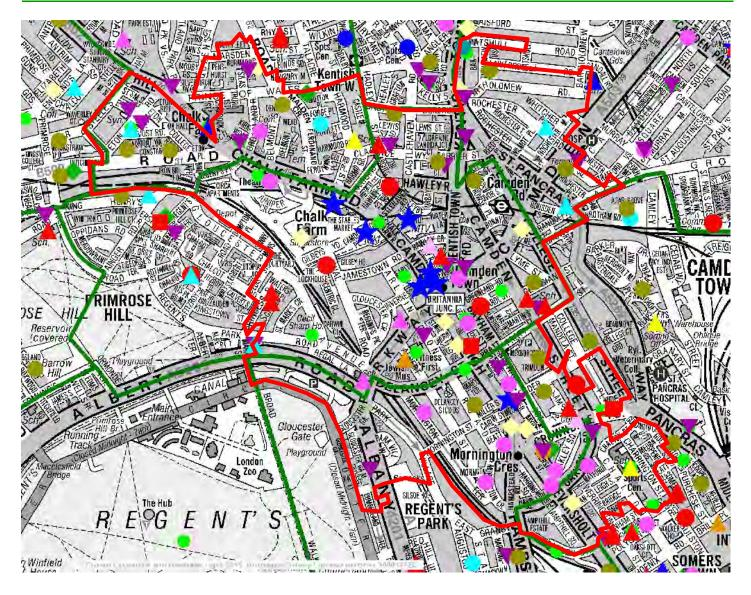
5 or more non-adopting households

Crime rates 2003/4-2013/14 (Camden Town with Primrose Hill ward)

Community safety	2003/04	2004/05	2005/06	2006/07	2007/08	2008/09	2009/10	2010/11	2011/12	2012/13	2013/14
Crime rate	460.4	437.2	399.5	424.4	393.1	421.7	387.4	379.0	416.1	392.4	328.3
Violence against the person rate	57.0	76.2	85.8	70.7	62.0	90.0	69.4	67.3	67.4	57.2	49.1
Sexual offences	1.4	2.5	2.4	2.3	2.3	1.2	2.0	2.8	3.6	3.9	2.5
Robbery rate	14.7	15.0	14.2	15.7	10.5	5.6	7.5	10.1	11.3	10.4	8.6
Burglary	29.2	24.1	21.7	25.4	22.8	18.2	16.7	17.5	16.2	14.1	17.5
Theft and handling rate	245.3	225.8	187.6	201.1	183.1	129.4	164.5	182.8	218.7	218.8	172.9
Criminal damage rate	32.1	29.1	27.6	26.4	20.8	16.5	15.6	14.3	14.8	11.7	10.6
Drugs rate	33.2	33.0	45.8	69.8	76.4	142.2	95.6	66.5	69.5	57.2	61.5

Significantly different	le							Ra	nge	
	ntra							Lowest		Highest
Significantly better	Cel									
Significantly worse	- Camden Central		Camden	Less	More	Variance		bood'N		pood'N
	No	%	%	Le	Š	< S				
Community safety (Camden Town with Primrose Hill ward)								Ward		Ward
Crime rate	328		124.4			203.9		Belsize		CTwPH
Violence against the person rate	49.		20.2			28.9		Belsize		CTwPH
Sexual offences	2.5		1.5			1.0		Belsize		Bloomsbury
Robbery rate	8.6		4.1			4.5		H'mpst'd Town		Bloomsbury
Burglary	17.		13.6			3.9		Belsize		H&CG
Theft and handling rate	172		67.1			105.8		Gospel Oak		Bloomsbury
Criminal damage rate	10.		6.9			3.7		Belsize, Hampstea		H&CG
Drugs rate	61.	5	9.0			52.5	1.6	H'mpst'd Town	61.5	CTwPH
Caring responsibilities								Neighbourh'd		Neighbourh'd
Total number of carers	2,31							N/A		N/A
% of residents that are carers	8.8	3	7.9			0.9		Fitzrovia		P'mnt Hill & Heath
% carers providing 1-19 hours unpaid care	1408	60.7	66.7			-6.0	54.3	Regents Park	80.0	Highgate Hill
% carers providing 20-49 hours unpaid care	402	17.3	14.1			3.3	9.7	Highgate Hill	21.7	Clerkenwell
% carers providing 50+ hours unpaid care	508	21.9	19.2			2.7	10.3	Highgate Hill	26.7	Somers Town
Digital inclusion										
% households without broadband	2223	16.8	17.3			-0.5	15.6	W. Hampstead	26.5	Somers Town
Use of services										
% households on 3-7 systems	8212	71.6	73.7			-2.1		Fitzrovia	79.6	Dartmouth Park
% households on 8 or more systems	1367	11.9	7.4			4.5	0.7	Highgate Hill	20.4	Somers Town
% citizens on 3-7 systems	11097	41.2	34.2			6.9	15.5	Fitzrovia	60.2	Somers Town
% citizens on 8 or more systems	13	0.0	0.021			0.0	0.0		0.06	Holborn
% disabled people using accessible transport	4126	15.3	16.3			-1.0	13.6	Euston	25.7	Highgate Hill
% older people using OPFP (Old Persons Freedom Pass)	2969	80.0	84.3			-4.2	76.3	Gospel Oak	89.6	P'mnt Hill & Heath
% disabled people using DPFB (Disabled Persons Freedom Pas	978	21.6	19.4			2.2	2.4	Highgate Hill	25.6	Camden NT
% disabled people using Blue Badges	788	17.4	19.1			-1.7	13.8	Bloomsbury	31.1	Highgate Hill
% adults on council's Adult Social Care system	4723	22.1	16.8			5.3	7.6	Highgate Hill		Somers Town
% children on council's Child Social Care system	2665	53.7	40.7			13.0		Highgate Hill	73.5	Holborn
% people with library accounts	11488	42.6	47.1			-4.5		Camden NT		Gospel Oak
% under 5s registered with Early Years	1347	91.8	79.0			12.9		Highgate Hill		Camden NT

Community buildings

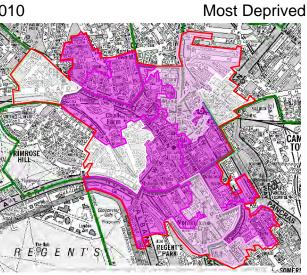


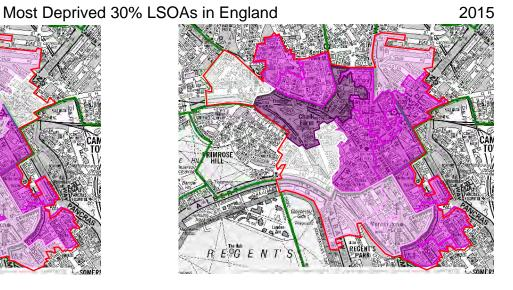
- Children's centre
- Community centre
- Day centre
- GP surgery
- Hall for hire
- Further/higher education
- Library
- Market
- Museum
- Pharmacist/chemist
- Places of worship
- Post office

Primary school
 Special school
 Secondary school
 Nursery school
 Independent school
 Job centre
 Police station
 Fire station
 Citizens Advice
 Leisure centre
 Tenants' and residents' hall/association

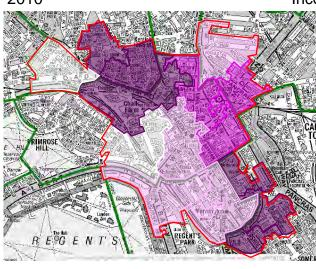
Within 10% most deprived in England 10% to 20% most deprived in England 20% to 30% most deprived in England Not within most deprived 30% in England

2010





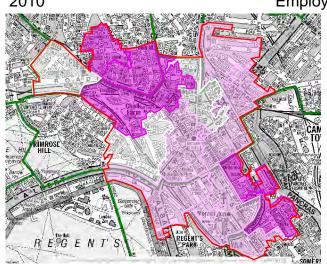
2010



Income Deprivation

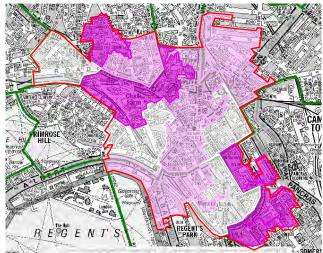
2015 REGEE N

2010



Employment Deprivation

2015

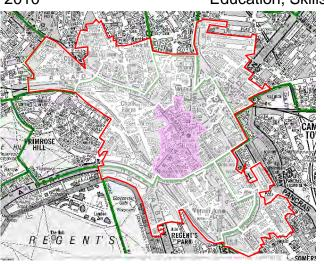


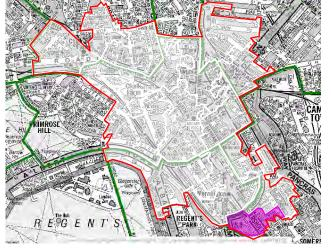
Within 10% most deprived in England 10% to 20% most deprived in England 20% to 30% most deprived in England Not within most deprived 30% in England

2010

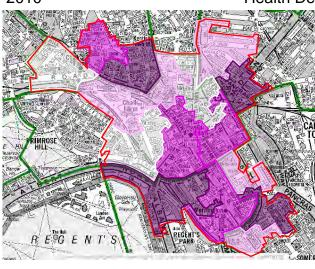
Education, Skills and Training Deprivation





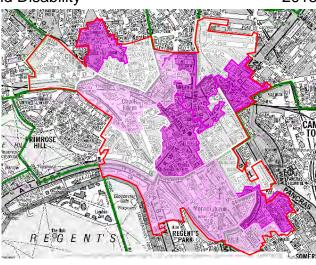


2010

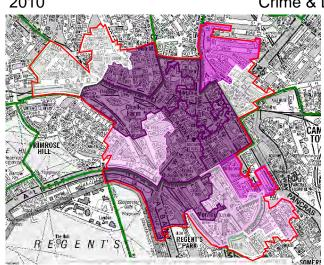


Health Deprivation and Disability

2015

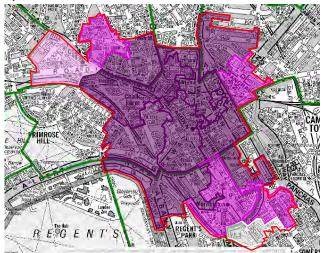


2010



Crime & Disorder Deprivation

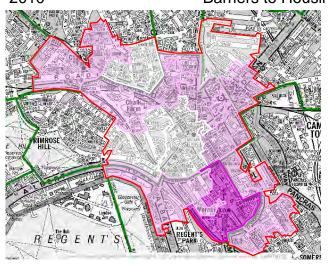
2015

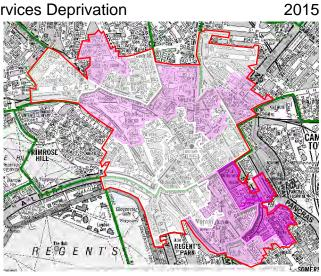


Within 10% most deprived in England 10% to 20% most deprived in England 20% to 30% most deprived in England Not within most deprived 30% in England

2010

Barriers to Housing and Services Deprivation

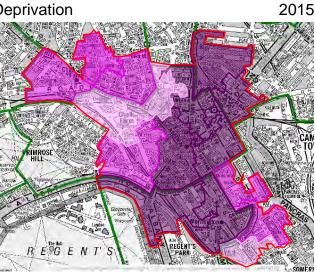






REGEN

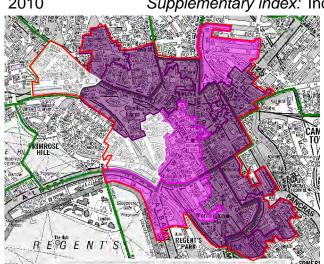
Living Environment Deprivation

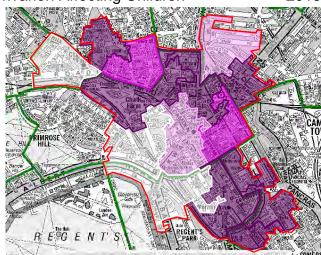




Supplementary index: Income Deprivarion Affecting Children

2015



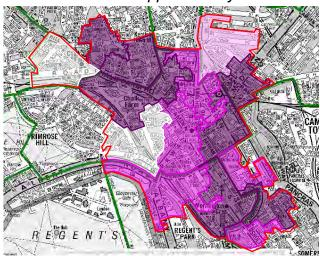


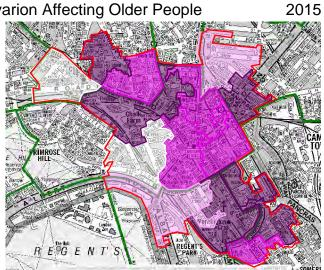
Within 10% most deprived in England 10% to 20% most deprived in England

20% to 30% most deprived in England Not within most deprived 30% in England

2010

Supplementary index: Income Deprivarion Affecting Older People





IMD: technical information

7 domains of deprivation: weighting



Income domain	
Adults and children in income support families	
Adults and children in income based Jobseeker's Allowance families	
Adults and children in Pension Credit (Guarantee) families	
Adults and children in certain Child Tax Credit families	
Asylum seekers receiveing subsitence/ accommodation support	
Employment domain	
Claimants of Jobseekers Allowance	
Claimants of Incapacity Benefit	
Claimants of Severe Disablement Allowance	
Claimants of Employment & Support Allowance	
Participants in New Deal for Under 25s	
Participants in New Deal for 25+	
Participants in New Deal for Lone Parents	
Education, skills & training domain	
Children:	
KS2 attainment	
KS3 attainment	
KS4 attainment	
Secondary school absence	
Staying on in education	
Entry to higher education	
Skills:	
Adult skills	
Health and disability domain	
Years potential life lost	
Comparative illness and disability ratio	
Acute morbidity	
Mood or anxiety disorders	

Crime domain
Recorded crime rates for the following composite indicators:
Burglary
Violence
Theft
Criminal damage
Barriers to housing and services domain
Geographical barriers:
Road distance to a GP, supermarket or convenience store, primary school, post office
Wider barriers:
Overcrowding
Housing affordability
Homelessness
Living environment domain
Indoors living environment:
Housing in poor condition
Housing without central heating
Outdoor living environment:
Air quality
Road traffic accidents

Community Services

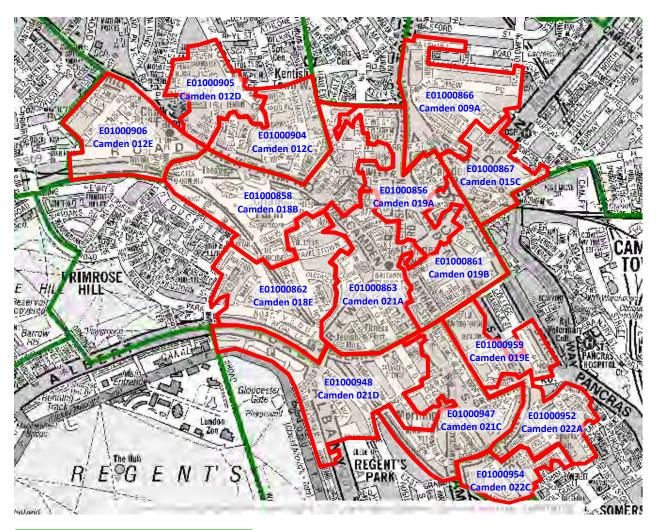
Arts and crafts
Working Men`s College Careers' advice
Employability Team (Camden Council Integrated Early Years Service) Harmoond Children`s Centre
Children's activities
Camden Town Library
Castlehaven Community Centre
Fairfield Playcentre Family Information Service
Harmoond Children's Centre
Integrated Early Years Service
Jewish Museum London
Ready Steady Go Camden
Reddot Academy Camden Rhino Turf
Salvation Army Chalk Farm Corps
South Hampstead Synagogue
St Martin's Community Centre
Theatro Technis
Community Centre
Castlehaven Community Centre
St Martin's Community Centre
St Pancras Community Centre
Cultural services
Art Box2
Arlington Gallery
Cecil Sharp House
Copy Cat Art
Etcetera Theatre Club
Good Worldwide
James Wigg Group Practice
Jewish Museum London
Lock One Batik Gallery
Painted Earth
Roundhouse
Shika Suki
The Hunterian Museum
Women and Health
Disabled people's services
Camden Children with Disabilities (MOSAIC) Kentish Town Health Centre
Kids - Kentish Town Health Centre
Drugs and alcohol advice
184
Alcohol Service
Ampthill Practice
CRI
Family and Parents Support Centre

Israe Wine Crown Prosting
James Wigg Group Practice
Mind in Camden
NSPCC Foundation 66 Family Alcohol Service
Thames Reach Spectrum Centre
English language classes
James Wigg Group Practice
Working Men`s College
Exercise classes
Charlie Ratchford Resource Centre
Castlehaven Community Centre
Elderly Local People Scheme
Somers Town Community Sports Centre
Triyoga
Working Men`s College
Family support
Camden Children with Disabilities (MOSAIC)
Camden Mediation Centre
Crowndale Centre – Camden Council
Harmoond Children's Centre
Hestia
PACE
Sudanese Children in Need
Further/Adult Education
Finn-Guild
Richard Cobden Learning Centre
Working Men`s College
Healthcare
Ampthill Practice
James Wigg Group Practice
Plender Street Practice
Prince of Wales Group Surgery
Homecare services
Arlington Road Project
Bluebird Care
Focus Care Link Approved Care Provider
Origin Housing Approved Care Provider
NHS Camden Provider Services
Higher education
Open University in London
Job Centre
Camden Town Jobcentre Plus
Kentish Town Job Centre
Learning disabilities services
Camden People First
Mayford Day Centre
PACE - Fairfield Play Centre
The Pirate Castle
Legal advice
184 St Michael's Church
St Micheal's Church

Library services			
Camden Town Library			
Finn-Guild			
Lunch club			
Charlie Ratchford Resource Centre			
Salvation Army Chalk Farm Corps			
Mental health services			
Ampthill Practice			
Camden Early Intervention Service			
Camden Listening and Counselling Centre			
Crescent Project			
Goodge Place Hostel			
James Wigg Group Practice			
Kings Terrace Project			
Mind in Camden			
Oakley Square Project			
One Support Mornington Crescent			
Open Minded - South Camden Community Team			
St Mungo`s Hostel (Oakley Square)			
St Mungo`s Supported Housing (Mornington Terrace)			
Women and Health			
Nursery care			
Bright Horizons Regent`s Park Nursery			
Camden Chinese Community Centre			
Cavendish School Nursery Class			
Fairfield Pre-School			
Harmood Children`s Centre			
Hawley Infant School			
Octagon Nursery School			
Ready Steady Go Camden			
Richard Cobden Primary School			
St. Marks Sq. Nursery School			
St Mary and St Pancras Church of England Primary School			
South Hampstead Synagogue			
Woodentots Montessori Nursery			
Over 60s' activities and services			
Charlie Ratchford Resource Centre			
Castlehaven Community Centre			
Elderly Local People Scheme			
Greenfield Pharmacy			
Salvation Army			
Somers Town Community Sport Centre			
South Hampstead Synagogue			
Pharmacy			
Boots			
Day Lewis Pharmacy			
J&HJ Vaghela			
JP Pharmacy			
· · · · ·			

Morrison's Pharmacy		
Rowlands Pharmacy		
Post Office		
Camden High Street Post Office		
Primary School		
Hawley Infant School		
Holy Trinity and St Silas Church of England Primary School		
Our Lady's Roman Catholic Primary School		
Primrose Hill Primary School		
Richard Cobden Primary School		
St Mary and St Pancras Church of England Primary School		
St Michael`s Camden Town Church of England Primary School		
Sexual health advice		
Morrison`s Pharmacy		
Crowndale Health Centre		
Training courses		
Collective Academy		
Pirate Castle		
SOVA Camden - Young People Mentoring Project		
Sudanese Children in Need		
Youth club		
Camden Integrated Youth Support Service (Iyss) After School Club		
Castlehaven Community Centre		
Integrated Youth Support Services		
Pirate Castle		
Somers Town Youth Centre		
Welfare advice		
Harmoond Children`s Centre		
James Wigg Group Practice		
Thames Reach Spectrum Centre		
Women and Health		

Appendix: Lower Super Output Areas



LSOA code	LSOA name
E01000856	Camden 019A
E01000858	Camden 018B
E01000861	Camden 019B
E01000862	Camden 018E
E01000863	Camden 021A
E01000866	Camden 009A
E01000867	Camden 015C
E01000904	Camden 012C
E01000905	Camden 012D
E01000906	Camden 012E
E01000947	Camden 021C
E01000948	Camden 021D
E01000952	Camden 022A
E01000954	Camden 022C
E01000959	Camden 019E