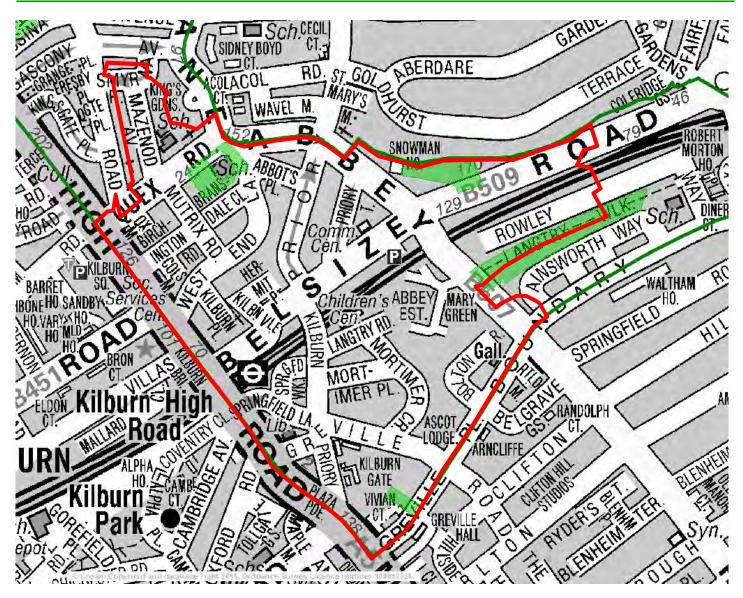
Kilburn Priory





Population: 6,671

Land area: 37.936 hectares

December 2015

Strengths

Economic

Significant retail presence
Has a designated town centre

Challenges

Society

Neighbourhood is very densely populated at 175.8 people per hectare (Camden: 105.4pph)

57.9% of people over 65 live alone (Camden: 42.2%)

18.1% of households are lone parent with dependent children (Camden: 6.4%)

1 of the 4 Kilburn Priory LSOAs is in the top 10% in England for probability of loneliness of those aged 65 and over

Economic

6.3% of working age residents are unemployed (Camden: 4.5%)

There are 0.8 jobs per capita of working age residents (Camden: 2.1 per capita)

20.5% of working age adults are in receipt of out of work benefits (Camden: 9.3%)

36.4% of lone parents are in receipt of Lone Parents' Allowance (Camden: 26.8%)

90.8% of families are receiving tax credits (Camden: 61.1%)

30.1% of residents are living in income deprivation (Camden: 19.1%)

52.3% of children are living in poverty (Camden 36.3%)

46.7% of older people are living in deprivation (Camden: 30.8%)

Health & Well-being

Men and women's life expectancy well below Camden average

17% of adults are obese (Camden: 12%)

31% of adults are overweight (Camden: 26%)

Community

22.5% of adults are on the adult social care system (Camden: 16.8%)

54.4% of children are on the children's social care system (Camden: 40.7%)

Multiple deprivation

Lower super output areas* that fall within 10% most deprived in England (Kilburn Priory = 4 LSOAs)

Income deprivation (2 LSOAs)

Crime and disorder deprivation (1 LSOA)

Living environment deprivation (2 LSOAs)

Income deprivation affecting children (2 LSOAs)

Income deprivation affecting older people (3 LSOA)

^{*} A lower super output area is a geography for the collection and publication of small area statistics. It has an average of roughly 1,500 residents and 650 households

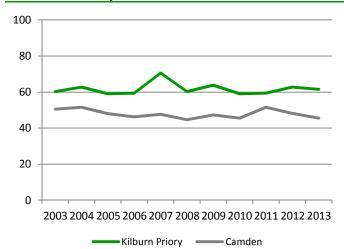
Social

4,104people live in Kilburn Priory, in 1,769 households

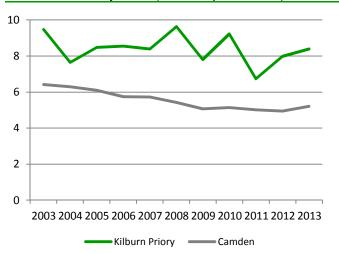
175.8
residents per hectare, comapred to 105.4 in Camden overall

There will be a population increase of 11.9% by 2028

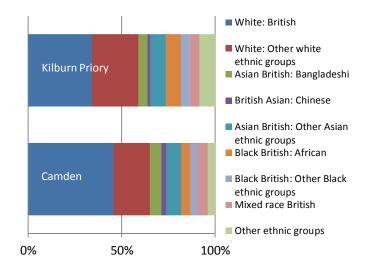
General fertility rate



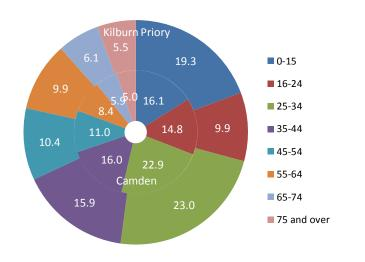
Crude mortality rate (deaths per 1,000)



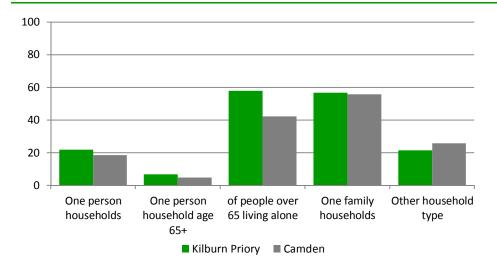
Ethnicity



Age



Households



There are

743

families in Kilburn Priory with dependent children and 1,415

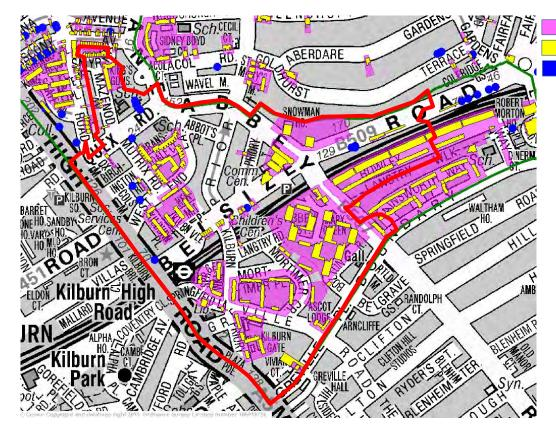
dependent children

57.9%

of people aged over 65 live alone compared to 42.2% in Camden

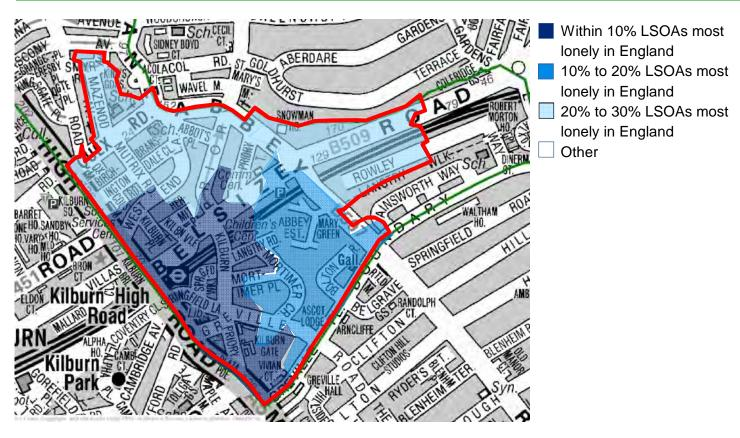
Social

Social housing



Council housing estateCouncil housing blockHousing association property

Probability of lonliness for those aged 65 and over



Social

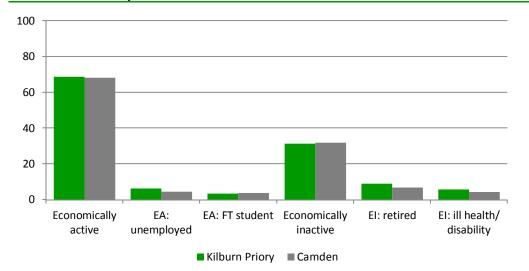
Significantly different						Camde	en range
Significantly better							18.1
Significantly worse	Kilburn	<u> </u>	Camden		nce	Lowest	Highest
			_	Less	Variance	N'hood	N'hood
Population Population	No.	%	%	_ ≥	>	Z	Z
Total people	667	1				1,710 Highgate Hill	32,159 West Hampstead
Population density people per hectare)	175.		105.4			10.9 Highgate Hill	182.3 Gospel Oak
Gender	173.	.o	105.4			10.9 Highgate Hill	102.5 Gospei Oak
Male	3149	47.2	48.9		-1.7	46.6 Dartmouth Park	55.5 Fitzrovia
Female	3522	52.8	51.0		1.8		53.4 Dartmouth Park
General Fertility Rate (Kilburn ward), trend data	5522	32.3	31.0		1.0	1 1.0 1 1.210 VIG	oo. I Dartillouti i ark
2003	178	60.3	50.5		9.8	N/A	N/A
2004	185	62.7	51.5		11.2		N/A
2005	177	59.0	48.0		11.0		N/A
2006	181	59.3	46.2		13.1	N/A	N/A
2007	219	70.6	47.6		23.0		N/A
2008	184	60.3	44.6		15.7	N/A	N/A
2009	204	63.8	47.3		16.5	N/A	N/A
2010	198	59.1	45.5		13.6	N/A	N/A
2011	199	59.4	51.5		7.9	N/A	N/A
2012	204	62.8	48.2		14.6	N/A	N/A
2013	203	61.5	45.5		16.0	N/A	N/A
Crude Mortality Rate (Kilburn ward) deaths per 1000, trend data							
2003	114	9.5	6.4		3.1	N/A	N/A
2004	92	7.6	6.3		1.3		N/A
2005	102	8.5	6.1		2.4		N/A
2006	103	8.6	5.7		2.8		N/A
2007	101	8.4	5.7		2.7		N/A
2008	116	9.6	5.4		4.2		N/A
2009	94	7.8	5.1		2.7	N/A	N/A
2010	111	9.2	5.1		4.1	N/A	N/A
2011	81	6.7	5.0		1.7	N/A	N/A
2012	96	8.0	4.9		3.0		N/A
2013	101	8.4	5.2		3.2	N/A	N/A

Population increase									
2018	8831	6.5	8.8		-2.3	4.7 E	Belsize Park	28.9	Somers Town
2023	9029	8.9	12.6		-3.7	7.0 E	Belsize Park	42.4	Somers Town
2028	9278	11.9	16.1		-4.2	9.5 E	Belsize Park	47.4	Somers Town
Ethnic Group (Jan 2013)									
% White English/Welsh/Scottish/N Irish	2339	34.0	44.0		-10.0	32.1	Somers Town	69.1	Highgate Hill
% White Irish	366	5.3	3.2		2.1	1.9 F	Regents Park	5.3	Kilburn Priory
% White Gypsy/Irish Traveller	8	0.1	0.1		0.0	0.0		0.2	H. Hill, Cl'well
% White Other	1352	19.7	19.0		0.7	11.5	Gospel Oak	25.6	Belsize Park
% Mixed White & Black Caribbean	78	1.1	1.1		0.0		itzrovia	2.0	Dartmouth Park
% Mixed White & Black African	61	0.9	0.8		0.1	0.2 H	Hihggate Hill		Swiss Cottage
% Mixed White & Asian	95	1.4	1.8		-0.4		Kings Cross, Some		Covent Garden
% Mixed Other	124	1.8	1.9		-0.1	1.0 H	Holborn		Euston
% Asian British Indian	174	2.5	2.8		-0.2		Gospel Oak		Fitzrovia
% Asian British Pakistani	61	0.9	0.7		0.2	0.1 H	Highgate Hill	1.4	Swiss Cottage
% Asian British Bangladeshi	314	4.6	5.7		-1.1		Highgate Hill		Somers Town
% Asian British Chinese	119	1.7	2.9		-1.2		Parliament Hill & H		Fitzrovia
% Asian British Other	326	4.7	4.0		0.7		Parliament Hill & H		Fitzrovia
% Black British African	563	8.2	4.9		3.3		Highgate Hill		Kings Cross
% Black British Caribbean	157	2.3	1.6		0.7	0.2 H	Highgate Hill		Gospel Oak
% Black British Other	158	2.3	1.7		0.6		Highgate Hill		Gospel Oak
% Other Ethnic Group Arab	344	5.0	1.6		3.4		Highgate Hill		Kilburn Priory
% Any Other Ethnic Group	236	3.4	2.3		1.2	0.6 H	Highgate Hill	3.2	Fitzrovia
Country of birth									
% born outside the UK	3193	47.9	42.5		5.4		Dartmouth Park		Swiss Cottage
% born in the EU	980	14.7	13.0		1.7		Dartmouth Park		Fitzrovia
% born in other countries	2213	33.2	29.5		3.7	17.3	Dartmouth Park	40.0	Swiss Cottage
Age (Jan 2013)									
% 0-15	1286	19.3	16.1		3.2		Covent Garden		Gospel Oak
% 16-24	661	9.9	14.8		-4.9		Highgate Hill		Fitzrovia
% 25-34	1533	23.0	22.9		0.1		Highgate Hill		West Hampstead
% 35-44	1062	15.9	16.0		0.0		Fitzrovia		Belsize Park
% 45-54	692	10.4	11.0	(-0.6		Fitzrovia		Highgate Hill
% 55-64	662	9.9	8.4		1.5		Fitzrovia		Highgate Hill
% 65-74	407	6.1	5.9		0.2		Fitzrovia		Highgate Hill
% 75 and over	368	5.5	5.0		0.5	2.7 F	Fitzrovia	7.7	Highgate Hill
Disability or Long Term health problem									
% day to day activities limited a lot	608	9.1	7.0		2.1		Highgate Hill		Gospel Oak
% day to day activities limited a little	608	9.1	7.4		1.7		Fitzrovia		Gospel Oak
% not limited	5455	81.8	85.6		-3.8	78.1	Gospel Oak	90.4	Highgate Hill

Disability							
Number of people with learning disabilities	11					N/A	N/A
Number of wheelchair users	88					N/A	N/A
Number of people partially sighted	32					N/A	N/A
Number of people with hearing loss	14					N/A	N/A
Religion							
% Christian	2460	36.9	34.0		2.9	28.8 Fitzrovia	39.2 Gospel Oak
% Buddhist	56	8.0	1.3		-0.4	0.3 Highgate Hill	2.0 Fitzrovia
% Hindu	74	1.1	1.4		-0.3	0.5 Dartmouth Park	3.2 Fitzrovia
% Jewish	185	2.8	4.5		-1.7	0.3 Somers Town	12.0 Highgate Hill
% Muslim	1363	20.4	12.1		8.3	0.9 Highgate Hill	27.8 Somers Town
% Sikh	13	0.2	0.2		0.0	0.0 Camden NT, Highg	0.5 Fitzrovia
% Other religion	28	0.4	0.6		-0.2	0.3 Holborn, S Town	1.0 Dartmouth Park
% of no religion	1166	17.5	25.5		-8.0	17.2 Regents Park	37.2 Camden New Town
% religion not stated	1326	19.9	20.5		-0.7	17.4 Somers Town	26.9 Fitzrovia
Adult Lifestage: Age 16-75 and over							
% adults with no dependent children	3882	72.1	73.7		-1.6	64.2 Gospel Oak	86.7 Fitzrovia
% adults with dependent children	1503	27.9	26.3		1.6	13.3 Fitzrovia	35.8 Gospel Oak
Housing							
Number of dwellings	587	1				798 Highgate Hill	14972 West Hampstead
Number of households	572	7				722 Highgate Hill	15154 West Hampstead
Household composition (people)							
% one person households	1454	21.8	18.6		3.2	12.3 Highgate Hill	27.7 Bloomsbury
% one person household age 65 and over	449	6.7	4.8		2.0	3.8 Camden New Towr	8.0 Primrose Hill
% of people over 65 living alone	775	57.9	42.2		15.7	21.8 Dartmouth Park	57.9 Kilburn Priory
% one family households	3787	56.8	55.7		1.1	36.4 Fitzrovia	67.8 Highgate Hill
% other household type (in a household with more than one family, share	1430	21.4	25.7		-4.3	17.5 Primrose Hill	35.1 Covent Garden
Families in households (families)							
% with dependent children in family (families)	743	49.0	44.5		4.5	33.1 Fitzrovia	55.8 Gospel Oak
Total number of dependent children (persons)	141	5				N/A	N/A
Lone parent households: 16-74 households							
% households that are lone parent households with dependent children	275	18.1	6.4		11.7	2.7 Primrose Hill	19.1 Kilburn Priory
Lone parents of all with dependent children							
% of all people with dependent children that are lone parents	275	18.3	13.4		4.9	3.8 Highgate Hill	19.5 Gospel Oak

Economic

Economic activity

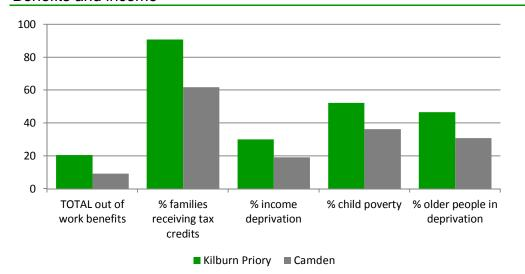


68.7%

of working age adults are economically active 9% are retired

There are
2,700 jobs
in Kilburn Priory,
0.8 jobs per capita of
working age residents

Benefits and income



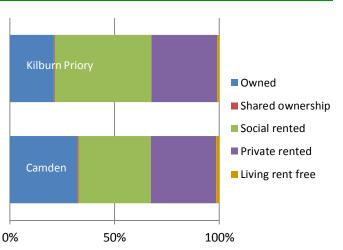
The average annual houshold income is £37,991

compared to £52,962 for Camden

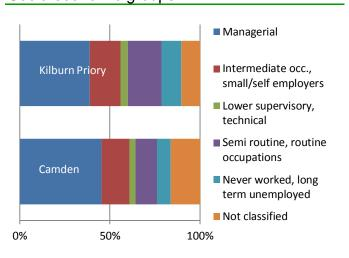
90.8%

of families are on tax credits compared to 61.8% for Camden families

Housing tenure

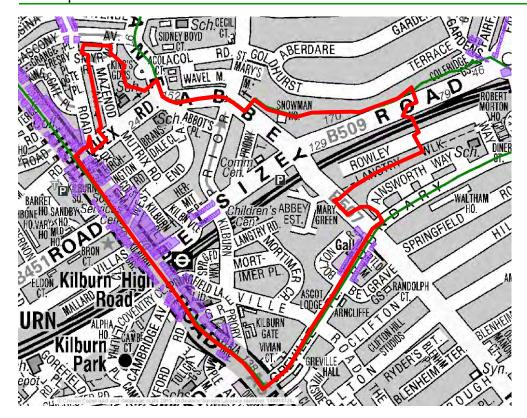


Socio-economic groups



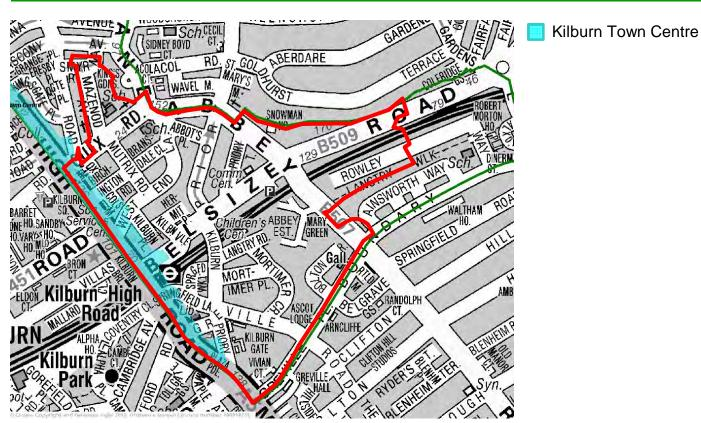
Economic

Retail presence



Retail premises

Designated Town Centre



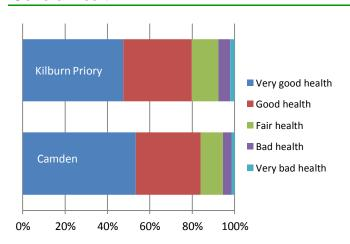
Economic

Significantly different							Camden range				
Significantly better								Lowest		Highest	
Significantly worse	No Kilburn	Priory %	% Camden	Less	More	Variance		pood"N		,hood	
Economic Activity: Age 16-74											
% economically active	3445	68.7	68.1			0.6	51.7	Euston	75.9	Belsize Park	
% economically active: unemployed	318	6.3				1.8	1.6	Highgate Hill	7.0	Gospel Oak	
% economically active: full time student	177	3.5				-0.3	1.7	Primrose Hill	8.5	Euston	
% economically inactive	1572	31.3	31.9			-0.6	24.1	Belsize Park	48.3	Euston	
% economically inactive: retired	450	9.0				2.1	5.4	Camden NT	10.6	Primrose Hill	
% economically inactive: ill health/disability	288	5.7	4.4			1.3	1.2	Highgate Hill	8.6	Gospel Oak	
Jobs											
Number of jobs	270	00					600	Highgate Hill	55,400	Bloomsbury	
Jobs per capita of persons of working age	0.	8	2.1			-1.3	0.2	Gospel Oak	19.1	Holborn	
Working hours											
% working part time	744	24.1	22.9			1.2	18.8	Belsize Park	64.3	Somers Town	
% working part time:men	321	10.4	9.2			1.2	6.6	Belsize Park	14.9	Somers Town	
% working part time: women	423	13.7	13.7			0.0	11.0	Holborn	22.4	Euston	
% working full time over 49 hours	561	18.2	23.0			-4.8	11.5	Somers Town	31.5	Primrose Hill	
% working 49+ hours men	356	11.5	15.4			-3.9	8.4	Somers Town	21.7	Hampstead	
% working 49+ hours women	205	6.6	7.6			-1.0	3.1	Somers Town	10.8	Primrose Hill	
Income											
MEAN Annual Household Income estimate	£37,	991	£52,962			-£14,970	£31,472	Somers Town	£96,649	Highgate Hill	
MEDIAN Annual Household Income estimate	£25,	825	£39,847			-£14,022	£23,520	Somers Town	£73,024	Highgate Hill	
Benefits claimants 16-74											
% receiving Job Seekers Allowance	135	3.9	2.5			1.4	0.5	Highgate Hill	4.8	Somers Town	
% receiving ESA and Incapacity Benefit	455	13.2				6.9	3.6	Highgate Hill	20.5	Gospel Oak	
% Ione parents receiving Lone Parent Allowance	100	36.4	26.8			9.6	0.0	Highgate Hill	41.7	Somers Town	
% receiving other income related benefits	15	0.4	0.3			0.1	0.0	H. Hill, P'mnt Hill 8	1.6	Clerkenwell	
% TOTAL out of work benefits	705	20.5				11.2	4.2	Highgate Hill	29.9	Somers Town	
% of families receiving tax credits	675	90.8	61.8			29.0	5.3	Highgate Hill	91.0	Somers Town	

Income deprivation (South Kilburn MSOA)							
% income deprivation	30	.1	19.1		11.0	7.1 Hampstead	34.4 Somers Town
% child poverty	52	52.3			16.0	9.8 Hampstead	52.3 Kilburn Priory
% older people in deprivation	46	.7	30.8		15.9	14.1 Hampstead	49.1 Somers Town
Childcare availability							
No. of nurseries	4					N/A	N/A
No of nursery places	18	1				N/A	N/A
No. of child minders	6					N/A	N/A
No. of childminding places	20	-				N/A	N/A
Childcare places per child under 5 (0-5)	540	0.37	0.27		0.1	0.02 P'mnt Hill & Heath	1.1 Highgate Hill
Housing tenure (persons)							
% owned	1396	20.9	32.0		-11.1	9.8 Euston	77.2 Highgate Hill
% shared ownership	28	0.4	0.6		-0.2	0.1 Clerkenwell	1.9 Kings Cross
% social rented	3080	46.2	34.7		11.5	1.9 Highgate Hill	68.6 Somers Town
% rented from the council	2427	36.4	24.9		11.5	1.4 Highgate Hill	55.7 Gospel Oak
% private rented	2099	31.5	31.1		0.3	14.5 Gospel Oak	49.9 Fitzrovia
% living rent free	68	1.0	1.6	(-0.6	1.0 W. Hampstead	3.3 Fitzrovia
Socio-economic group: 16-74							
% higher managerial, administrative and professional	706	14.1	19.1		-5.1	6.9 Euston, S. Town	29.9 Highgate Hill
% lower managerial, administrative and professional	1239	24.7	26.2		-1.5	12.9 Euston	36.7 Highgate Hill
% intermediate occupations	457	9.1	7.9		1.2	4.9 Fitzrovia	9.7 Gospel Oak
% small employers and own account workers	401	8.0	7.5		0.5	4.5 Fitzrovia	11.2 Highgate Hill
% lower supervisory and technical	199	4.0	3.4		0.6	2.1 H'mpstd, H. Hill, R.	5.6 Gospel Oak
% semi-routine occupations	523	10.4	7.2		3.3	3.1 Highgate Hill	12.6 Gospel Oak
% routine occupations	420	8.4	4.8		3.6	1.6 Highgate Hill	9.0 Gospel Oak
% never worked	421	8.4	5.9		2.5	1.9 Highgate Hill	13.1 Somers Town
% long term unemployed	130	2.6	1.8		0.8	0.4 Highgate Hill	2.9 Clerkenwell
% not classified	521	10.4	16.3		-5.9	6.8 Primrose Hill	43.5 Fitzrovia

Health & Well-being

General health



79.8% of residents rate their health as good or very good, compared to the Camden average (84%)

Life expectancy



Women: **79.8** Camden: 84

Causes of death

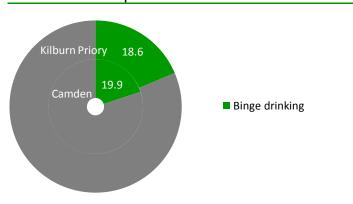
Primary: Cardiovascular disease

Secondary: Cancer

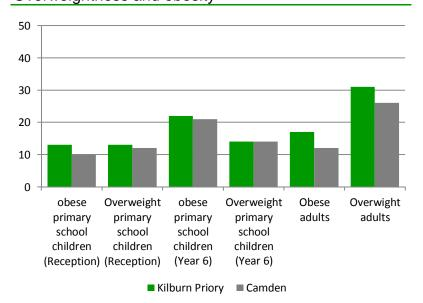
Smoking

There are
1,339 smokers
in Kilburn Priory.
Smoking prevalance is 22%
Compared to 20% for Camden

Alcohol consumption



Overweightness and obesity



Mental health conditions

2%
of residents have diagnosis of serious
mental illness

18% of residents have a diagnosis of either anxiety or depression

Health & Well-being

Significantly different							Camde	n range	
Significantly better							Lowest		Highest
Oignificantly better									
Significantly worse	No Kilburn Priory	Camden %	Less	More	Variance		N'hood		N'hood d
Wellbeing									
Level of life satisfaction	7.1	7.2			-0.1	7.0			Highgate Hill
Level of happiness	7.0	7.1			-0.1	6.9			Highgate Hill
Level of worthwhileness	7.3	7.4			-0.1	7.2		7.8	Highgate Hill
Life expectancy (South Kilburn MSOA)									
Men	73.8	79.0			-5.2		K. Town ward		Belsize ward
Women	79.8	84.0			-4.2	79.4	K. Town ward	88.8	H&CG ward
General health									
% very good health		17.4 53.4	_		-6.0		Gospel Oak		Primrose Hill
% good health		32.3 30.6	_		1.8		Primrose Hill		Covent Garden
% fair health		1 2.5 10.4	_		2.1		Primrose Hill		Somers Town
% bad health	381	5.7 4.2	2		1.5		Primrose Hill		Gospel Oak
% very bad health	133	2.0 1.4	l l		0.6	0.0	Primrose Hill	2.8	G. Oak, S. Town
Main causes of death									
Primary	CVD						N/A		N/A
Secondary	Cancer						N/A		N/A
Healthy eating (South Kilburn MSOA)									
% of adults eating healthily	3	37.6 41.6	6		-4.0	29.8	S. Town MSOA	51.3	Hampstead ward
Overcrowding									
% person living in overcrowding	2127	26.0 20.2	2		5.8	5.0	Highgate Hill	33.0	Somers Town
Obesity									
% obese primary school children (Reception class)		13.0			3.0		Dartmouth Park		Euston
% overweight primary school children (Reception class)		13.0 12			1.0	6.0	Euston	16.0	Gospel Oak
% obese primary school children (Year 6)		22.0 21			1.0	11.0	Camden NT	29.0	Euston
% overweight primary school children (Year 6)	19 1	14.0 14			0.0	8.0	Dartmouth Park	22.0	Euston
% obese adults	946	17.0 12			5.0	9.0	Bloomsbury	19.0	G. Oak, S. Town
% overweight adults	1699	31.0 26	<u> </u>		5.0	17.0	Fitzrovia	32.0	Clerkenwell

Alcohol consumption						
% adults binge drinking (South Kilburn MSOA)	18.6	19.9	•	-1.3	12.3 S. Town MSOA	24.8 H&CG ward
% higher or increased risk drinkers	275	5.0 7	•	-2.0	3.0 Regents Park	12.0 Camden NT
Smoking prevalence and mortality						
Number of smokers	1,339				N/A	N/A
% smoking prevalence	22	20	1	2.0	12.0 Fitzrovia, H. Hill	27.0 Gospel Oak
Average number of deaths from lung cancer or COPD	9.7				N/A	N/A
Rate of deaths lung cancer COPD per 1,000	2.1	0.8)	1.3	0.6 Covent Garden	2.9 Euston
Average number of deaths from heart disease	10.0				N/A	N/A
Rate of deaths lung cancer COPD per 1,000	2.2	1.0)	1.2	0.6 Clerkenwell, Holbor	2.2 Kilburn Priory
Mental health conditions						
% diagnosis of serious mental health illness	118	2.0 2		0.0	0.0 Fitzrovia	2.0
% diagnosis of either anxiety or depression	1065	1 8.0 15		3.0	6.0 Fitzrovia	19.0 Gospel Oak

^{*} NSD - no significant difference

Environment & Transport

Land

The total land area of Kilburn Priory is 37.936 hectares 16.3% of land in Kilburn Priory is public green space

Access to parks and nature

72.3%

of homes in Kilburn Priory have access to a local, small or pocket park

39.7%

of homes in Kilburn Priory have access to nature

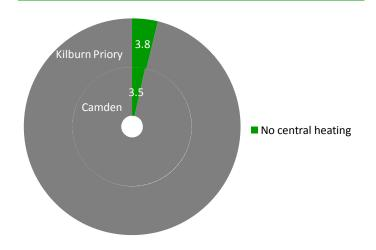
Transport

Kilburn Priory has an average public transport accessibility score of **5.5** (out of 8)

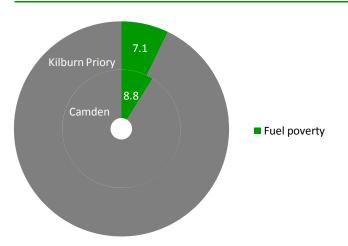
Main roads

The main roads in Kilburn Priory are:
Kilburn High Road
Abbey Road
Belsize Road

Central heating

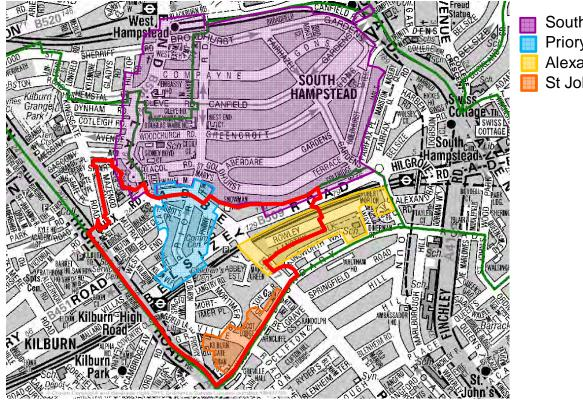


Fuel



Environment & Transport

Conservation areas (C. A.)



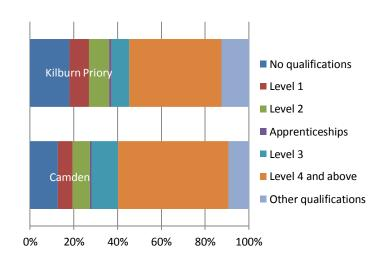
South Hampstead C. A.
Priory Road C. A.
Alexandra Road C. A.
St John's Wodd C. A.

Environment & Transport


Significantly different						Camd	en range
Significantly better						Lowest	Highest
Significantly worse	ool Kilburn Priory	% Camden	Less	More	Variance	pood'N	N'hood
Land							
Total area (hectares)	37.936					33.599 Euston	385.346 Hamsptead
Land use							
Domestic gardens (hectares)	7.038					N/A	N/A
Public green space (hectares)	6.173					N/A	N/A
% of total land area that is public green space	16.3	24.8			-8.5	1.6 Covent Garden	73.0 P'mnt Hill & Heath
Public green space per capita (square metres)	9.3	24.5			-15.2	1.3 sqm Covent Garden	599.3 sqm Highgate Hill
Access to nature and parks (Kilburn ward)							
% homes deficient access to regional park	100.0					0.0	100.0
% homes deficient access to metropolitan park	0.0					0.0	16.7
% homes deficient access to district park	100.0					0.0	100.0
% homes deficient access to LSPP	27.7					0.0	65.7
% homes deficient access to nature	60.3					0.0	98.2
Transport							
Number of bus routes	13					N/A	N/A
Number of Underground stations	0					N/A	N/A
Number of Overground stations	1					N/A	N/A
% that travel to work by bicycle	146 2.9	6.5			-3.6	8.9 Dartmouth Park	2.2 Fitzrovia
Public transport accessibility level (PTAL) score	5.5	5.6			-0.1	2.8 Highgate Hill	8.0 H'brn, C. G'dn, C'wll
Number of cars or vans in the area	1189					N/A	N/A
% households with 2 or more cars or vans	138 4.3	7.1			-2.8	0.6 Camden New Tow	34.9 Highgate Hill
Main roads	Kilburn High Road	, Belsize R	oad, Abbey	y Road		•	
Annual air emmissions (Kilburn ward)							
Particulate matter (PM10) range	19.3					18.3 Highgate ward	21.5 H&CG ward
Nitrogen oxide (NOx) range	68.3					52.0 Highgate ward	92.2 H&CG ward
Nitrogen dioxide (NO2) range	40.1					33.8 Highgate ward	49.6 H&CG ward
Central heating and fuel							
% households with no central heating	123 3.8	3.5			0.3	1.9 Highgate Hill	6.2 Holborn
% households in fuel poverty	217 7.1	8.8			-1.7	7.0 Regents Park	14.5 Fitzrovia

Knowledge, Skills & Experience

Qualifications



English language proficiency



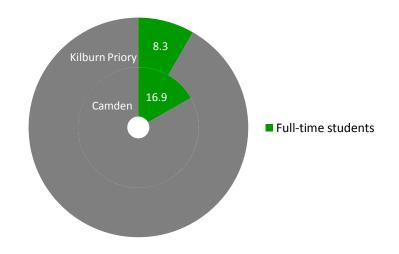
Industry

There are more working age residents employed in the professional, scientific and technical than any other industry

Work skills & experience

The top work experience skill in Kilburn Priory is for **marketing**

Full-time students



There are
552
full-time students
living in Kilburn Priory

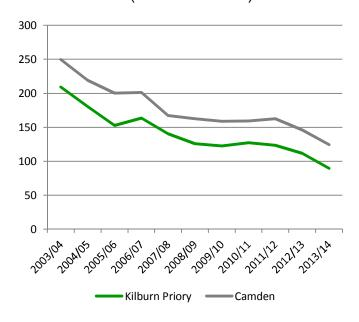
Knowledge, Skills & Experience

Significantly different						Camden range				
Significantly better							Lowest		Highest	
Significantly worse		Priory	Camden	Less More	Variance		N'hood		N'hood	
Out l'élactions de la 40 au li Outre	No	%	%	Γ _Θ	>		Ē		Ž	
Qualifications: Age 16 and Over	005	40.0	40.7	_	0.4	4.0	110	05.0	0 10 1	
% with no qualifications % with Level 1: 4 O Levels/GCSEs/CSEs/NVQ Level 1	385	10.3	12.7		-2.4		Highgate Hill		Gospel Oak	
·	217	5.8	6.8		-1.0		Fitzrovia		Gospel Oak	
% with Level 2: 5+ O Levels etc (A*-C), 1 A Level, NVQ Level 2	325 22	8.7 0.6	7.8 0.8	F	0.9 -0.3		Fitzrovia Fitzrovia		Somers Town Holborn	
% on Apprenticeships % with Level 3: 2 A Levels, NVQ Level 3	693	18.5			6.5		Primrose Hill		Fitzrovia	
% with Level 3: 2 A Levels, NVQ Level 3 % with Level 4 and above: Batchelors degree, Masters degree, PhD, NV		43.5					Somers Town		Highgate Hill	
% with Level 4 and above: Batchelors degree, Masters degree, PhD, NV with other qualifications: Vocational/work qualifications, foreign n-spe		43.5 12.5			-7.0 3.3		Highgate Hill		Kilburn Priory	
Education (South Kilburn MSOA)	407	12.3	9.2		ა.ა	5.5	nigrigate niii	12.3	Kilburi Phory	
% achievening KS4 GCSE 5+ A*-C (inc English & Maths)		62.2	59.9		2.3	/R 0	H. Town ward	60.1	R. Park Ward	
Proficiency in English: Age 3 and over		02.2	39.9		2.3	40.5	TI. TOWIT Wald	09.1	IX. I alk Walu	
% whose main language English	2934	72.4	76.5		-4.1	66.9	Somers Town	92.6	Highgate Hill	
MLNE: % that speak English very well	708	17.5	12.8		4.7		Highgate Hill		Covent Garden	
MLNE: % that speak English well	293	7.2	7.4		-0.2		Highgate Hill		Somers Town	
MLNE: % that cannot speak English well	97	2.4	2.7		-0.3		Highgate Hill		Somers Town	
MLNE: % that cannot speak English	18	0.4			-0.1		Highgate Hill		Somers Town	
Full-time students							5 5			
No. of full time students	94	15					N/A		N/A	
% of residents that are full time students	23	.0	16.9		6.1	5.7	Primrose Hill	38.6	Euston	
Industry										
Top three industries residents employed (highest first)	Professio	nal, Scier	ntific and T	Technical Activities						
	Wholesal	e and Re	tail Trade							
	Human H	ealth and	Social W	ork Activities						
Occupation										
Rank of top 5 work skills and knowledge (highest first)	Marketing									
				ninistration						
	Sales Ass									
	Teaching									
	Artistic, L	iterary an	d Media							

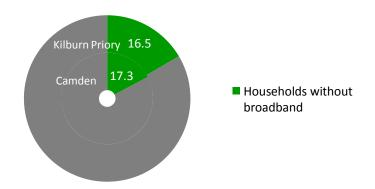
MLNE: Main language not English

Community safety

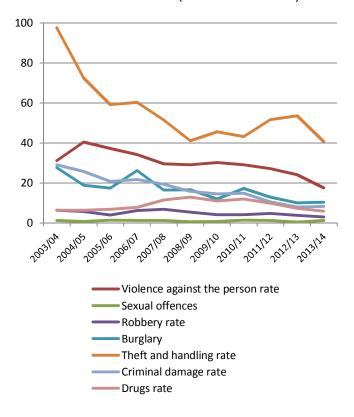
Total crime rate (2003/4-2013/14)



Digital inclusion



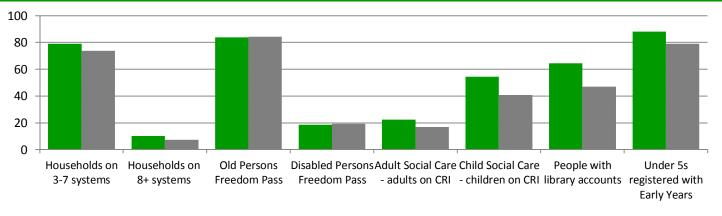
Notifiable crimes rate (2003/4-2013/14)



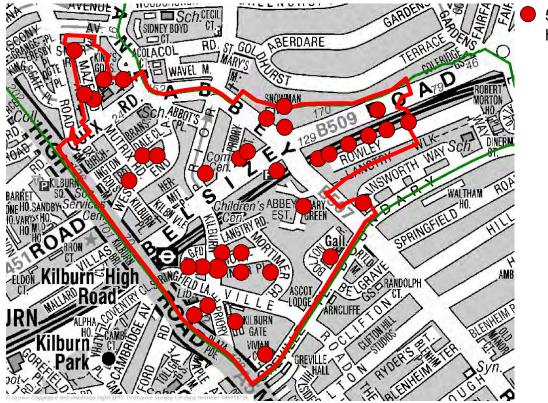
Caring responsibilities

There are 537 carers in Kilburn Priory equating to 8% of the overall population

Use of services



Broadband non-adopting households



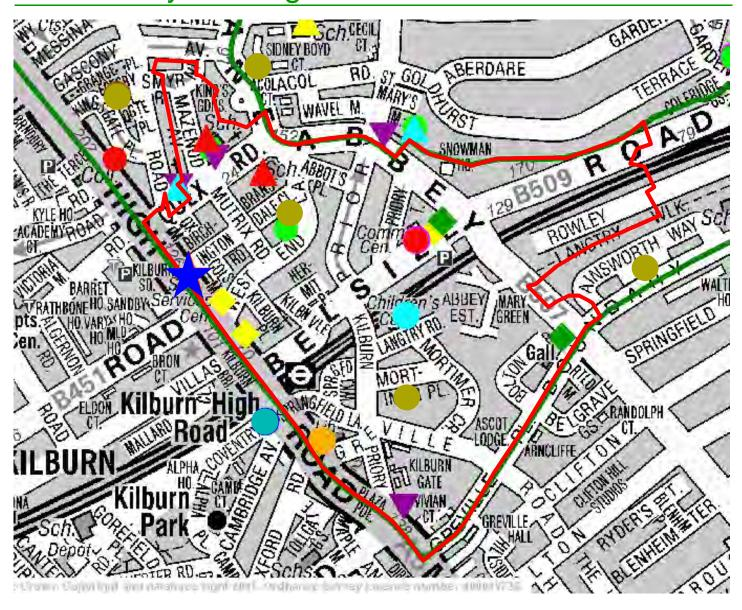
5 or more non-adopting households

Crime rates 2003/4-2013/14 Kilburn ward

	2003/04	2004/05	2005/06	2006/07	2007/08	2008/09	2009/10	2010/11	2011/12	2012/13	2013/14
Crime rate	209.1	180.3	152.8	163.3	140.4	126.1	122.5	127.4	123.4	111.6	89.4
Violence against the person rate	31.2	40.5	37.2	34.3	29.6	29.0	30.3	29.1	27.2	24.1	17.6
Sexual offences	1.4	0.8	1.5	1.3	1.3	0.7	0.9	1.4	1.3	0.5	1.3
Robbery rate	6.4	5.7	4.1	6.3	6.9	5.5	4.1	4.1	4.9	3.8	3.1
Burglary	27.7	18.8	17.4	26.3	16.4	16.6	12.0	17.3	12.9	10.0	10.3
Theft and handling rate	97.5	72.5	59.2	60.2	51.5	41.0	45.6	43.2	51.6	53.6	40.7
Criminal damage rate	29.1	25.8	20.8	21.8	19.4	15.8	14.5	14.9	10.5	8.0	8.4
Drugs rate	6.4	6.5	6.9	7.8	11.5	12.9	11.1	12.0	9.9	7.3	6.0

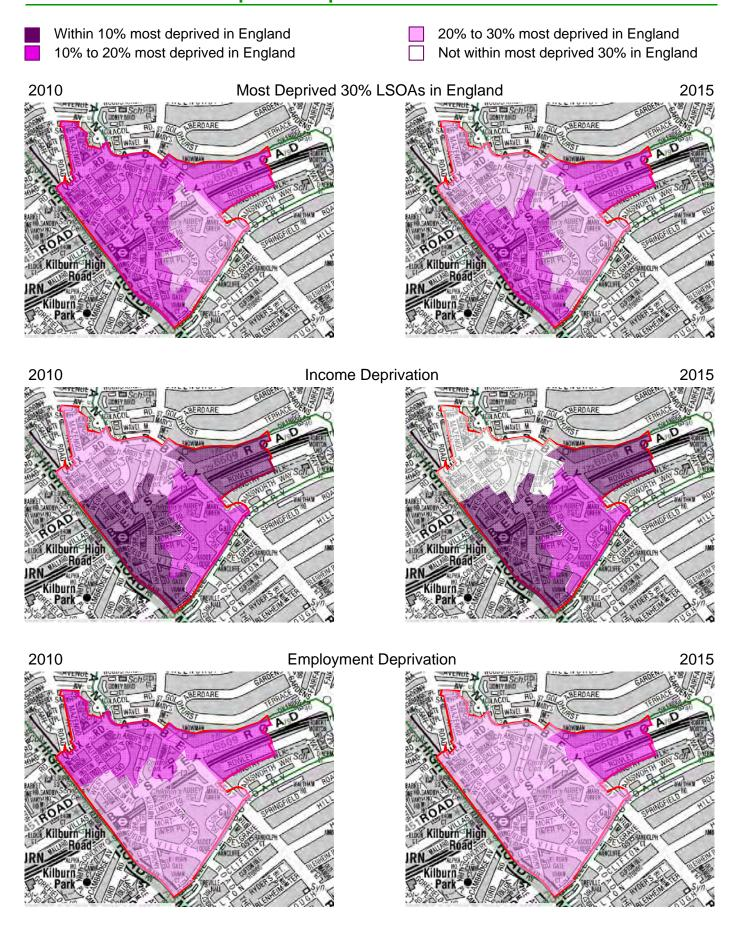
Significantly different							Camden range			
O' Transfel on a								Lowest		Highest
Significantly better										
Significantly worse	Kilburn	Priory	Camden	SS	More	/ariance		pood'N		pood, N
	No	%	%	Less	Σ	Va		Z Ł		Z E
Community safety (Kilburn ward)								Ward		Ward
Crime rate*	89.		124.4			-35.0		Belsize		CTwPH
Violence against the person rate	17.		20.2			-2.6		Belsize		CTwPH
Sexual offences	1.3		1.5			-0.2		Belsize		Bloomsbury
Robbery rate	3.		4.1			-1.0		H'mpst'd Town		Bloomsbury
Burglary	10.		13.6			-3.3		Belsize		H&CG
Theft and handling rate	40.		67.1			-26.4		Gospel Oak		Bloomsbury
Criminal damage rate	8.4		6.9			1.5		Belsize, Hampstea		H&CG
Drugs rate	6.0	0	9.0			-3.0		H'mpst'd Town	61.5	CTwPH
Caring responsibilities								Neighbourh'd		Neighbourh'd
Total number of carers	53							N/A		N/A
% of residents that are carers	8.0		7.9			0.1		Fitzrovia		P'mnt Hill & Heath
% carers providing 1-19 hours unpaid care	321	59.8	66.7			-7.0		Regents Park		Highgate Hill
% carers providing 20-49 hours unpaid care	96	17.9	14.1			3.8		Highgate Hill		Clerkenwell
% carers providing 50+ hours unpaid care	120	22.3	19.2			3.2	10.3	Highgate Hill	26.7	Somers Town
Digital inclusion										
% households without broadband	572	16.5	17.3			-0.8	15.6	W. Hampstead	26.5	Somers Town
Use of services										
% households on 3-7 systems	2534	79.0	73.7			5.4		Fitzrovia		Dartmouth Park
% households on 8 or more systems	327	10.2	7.4			2.8		Highgate Hill		Somers Town
% citizens on 3-7 systems	3329	49.9	34.2			15.7		Fitzrovia		Somers Town
% citizens on 8 or more systems	3	0.0	0.021			0.0	0.0			Holborn
% disabled people using accessible transport	1235	18.5	16.3			2.2	13.6	Euston	25.7	Highgate Hill
% older people using OPFP (Old Persons Freedom Pass)	943	83.8	84.3			-0.5		Gospel Oak	89.6	P'mnt Hill & Heath
% disabled people using DPFB (Disabled Persons Freedom Page 1997)		18.6	19.4			-0.8		Highgate Hill		Camden NT
% disabled people using Blue Badges	218	17.9	19.1			-1.1		Bloomsbury		Highgate Hill
% adults on council's Adult Social Care system	1188	22.5	16.8			5.7	7.6	Highgate Hill	30.1	Somers Town
% children on council's Child Social Care system	757	54.4	40.7			13.7	9.1	Highgate Hill	73.5	Holborn
% people with library accounts	4300	64.5	47.1			17.3	33.7	Camden NT	60.3	Gospel Oak
% under 5s registered with Early Years	399	88.1	79.0			9.1	40.9	Highgate Hill	100.0	Camden NT

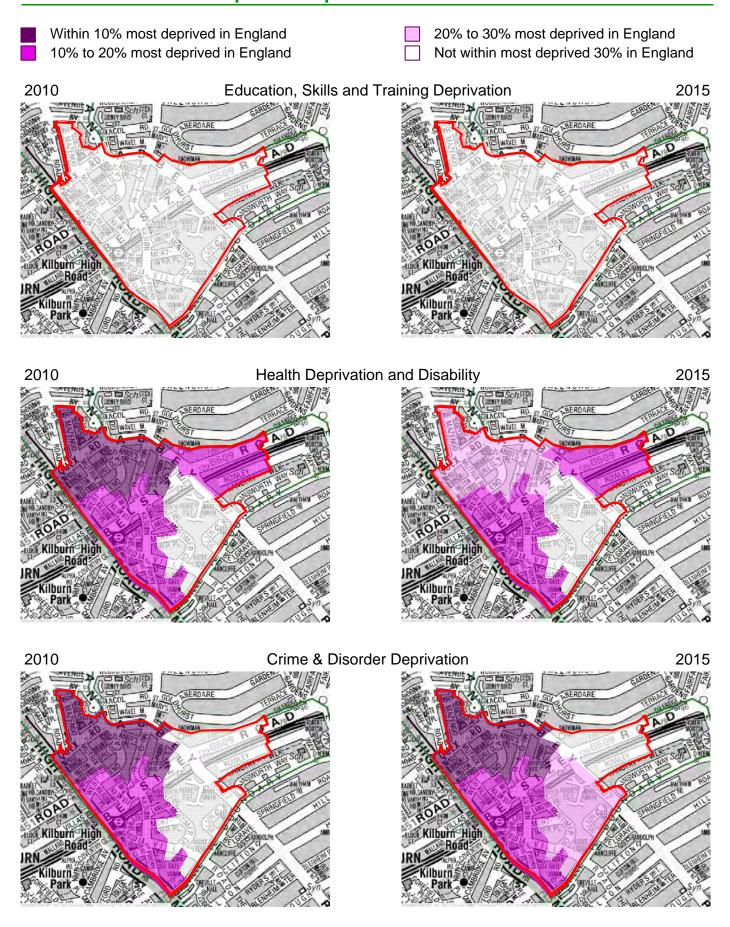
Community buildings

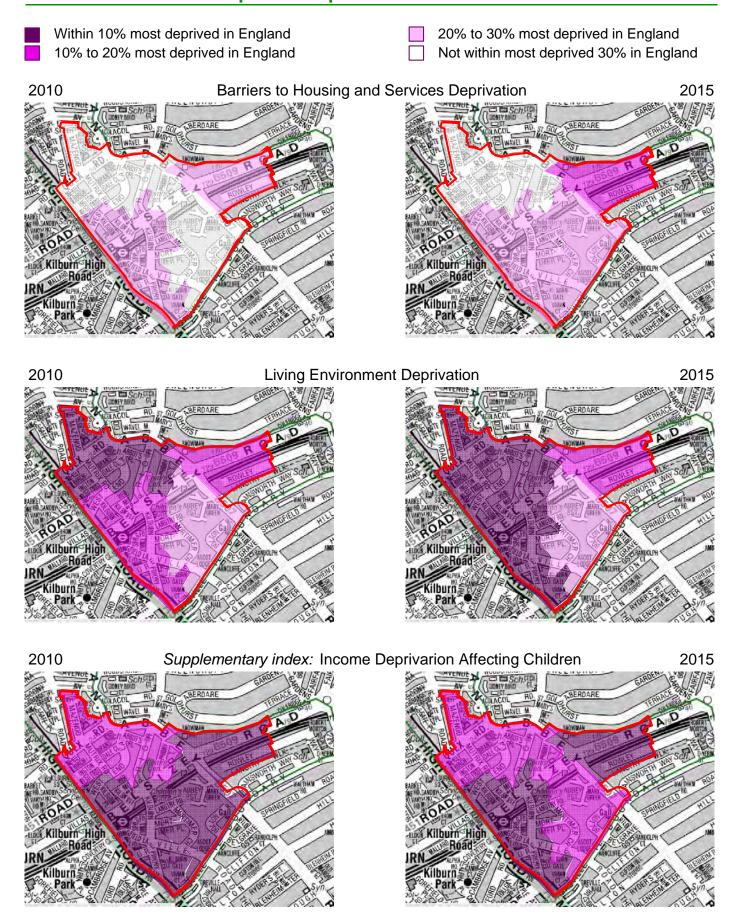


- Children's centre
- Community centre
- Day centre
- **GP** surgery
- Hall for hire
- Further/higher education
- Library
- Market
- Museum
- Pharmacist/chemist
- Places of worship
- Post office

- Primary school
- Special school Secondary school
- Nursery school
- Independent school
- Job centre
- Police station
- Fire station Citizens Advice
- Leisure centre
- Tenants' and residents' hall/association








Within 10% most deprived in England 10% to 20% most deprived in England	20% to 30% most deprived inNot within most deprived 30%	•
2010 Supplementary index: Income De	eprivarion Affecting Older People	2015
AV CONTRACTOR NO. S. GOT SEROARE STATE OF THE STATE OF T	AV (CONTROL OF THE C	BINDER PROPERTY OF THE PROPERT
EARCH AND STATE OF THE PARTY AND THE PARTY A	HART HIGH	STANGE OF THE ST

IMD: technical information

7 domains of deprivation: weighting



Technical definitions

	lomain

Adults and children in income support families

Adults and children in income based Jobseeker's Allowance families

Adults and children in Pension Credit (Guarantee) families

Adults and children in certain Child Tax Credit families

Asylum seekers receiveing subsitence/ accommodation support

Employment domain

Claimants of Jobseekers Allowance

Claimants of Incapacity Benefit

Claimants of Severe Disablement Allowance

Claimants of Employment & Support Allowance

Participants in New Deal for Under 25s

Participants in New Deal for 25+

Participants in New Deal for Lone Parents

Education, skills & training domain

Children:

KS2 attainment

KS3 attainment

KS4 attainment

Secondary school absence

Staying on in education

Entry to higher education

Skills:

Adult skills

Health and disability domain

Years potential life lost

Comparative illness and disability ratio

Acute morbidity

Mood or anxiety disorders

Crime domain Recorded crime rates for the following composite indicators: Burglary Violence Theft Criminal damage Barriers to housing and services domain Geographical barriers: Road distance to a GP, supermarket or convenience store, primary school, post office Wider barriers: Overcrowding Housing affordability Homelessness Living environment domain Indoors living environment: Housing in poor condition Housing without central heating Outdoor living environment: Air quality Road traffic accidents

Community Services

Blossom Kidz Ltd

Langtry Childrens Centre

Adult social care advice Abbey Medical Centre Careers' advice Langtry Children's Centre Children's activities Kilburn Library Centre Langtry Children's Centre Abbey Community Centre **Priory Community Hall** Alexandra and Ainsworth Tenants and Residents Association Alexandra Resource Centre (ARC) [SHAK] Community centre Abbey Community Centre **Cultural services** Avantgarde Gallery Ben Uri Gallery London Museum of Jewish Art **Boundary Gallery** Pryory Art Drugs and alcohol advice Abbey Medical Centre P3 Kilburn and Brent Link Worker Service **English language classes** Abbey Community Centre **Exercise classes Abbey Community Centre** Alexandra and Ainsworth Tenants and Residents Association Family support **Abbey Community Centre** Further/Adult Education South Hampstead Education and Life-long Learning (Shell) Centre [SHAK] Good neighbours' scheme London Irish Centre Older Persons Outreach Service Henna Asian Women's Group Healthcare Belsize Priory Medical Practice Abbey Medical Centre Job Centre Kilburn Jobcentre Plus **Library services** Kilburn Library Centre **Mental health services** Abbey Medical Centre Nursery care Maria Montessori School Abacus Ark

The Learning Tree

Over 60s' activities and services

Abbey Community Centre

St Mary` Church

Pharmacies

ABC Drug Stores

Boots

Superdrug Stores

Primary School

St Eugene de Mazenod Roman Catholic School

St Marys Kilburn Church of England Primary School

Sexual health advice

Mosaic LGBT Youth Centre (Brent)

Tenants' or Residents' Association

Alexandra and Ainsworth Tenants and Residents Association

Training courses

South Hampstead Education and Life-long Learning (Shell) Centre [SHAK]

Youth club

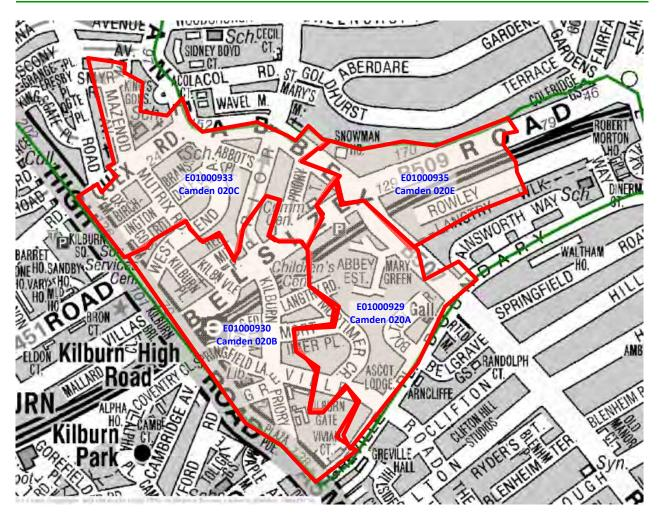
P3 Navigator Kilburn

Alexandra Resource Centre (ARC) [SHAK]

Welfare advice

Camden Citizen Advice Bureau - Abbey Medical Centre

Appendix: Lower Super Output Areas



LSOA code	LSOA name
E01000929	Camden 020A
E01000930	Camden 020B
E01000933	Camden 020C
E01000935	Camden 020E